Site Inventory Form State Historical Society of Iowa (November 2005)	☐ Contributes to a poter	known boundaries (er Contributing	contributing nknown boundaries isted  De-listed  NHL DOE
1. Name of Property			
historic name United States Post	Office - Waverly		
other names/site number			
2. Location			
street & number 124 2nd St. SE city or town Waverly Legal Description: (If Rural) Towns  (If Urban) Subdivision Origina	·		ounty <u>Bremer</u> e No. Section Quarter of Quarter
3. State/Federal Agency Certific			
4. National Park Service Certific			
5. Classification			
Category of Property (Check only o			
<ul><li>□ building(s)</li><li>□ district</li><li>□ site</li><li>□ structure</li><li>□ object</li></ul>	If Non-Eligible Prop Enter number of: buildings sites structure objects Total	Contribu	le Property, enter number of: uting Noncontributing
Name of related project report or me Title Waverly East Bremer Ave. Comme 6. Function or Use			t part of a multiple property examination).  Historical Architectural Data Base Number 09-029
Historic Functions (Enter categories	from instructions)	Current Functions	6 (Enter categories from instructions)
04F GOVERNMENT/post office	,	04F GOVERNMEN	•
7. Description		Motoriolo (Fatanasta	and a form in the street in a
Architectural Classification (Ente	categories from instructions)	Materials (Enter cate	gories from instructions)
06B LATE 19TH & 20TH C. REVIV	/ALS/Colonial Revival	foundation	10 CONCRETE
		walls (visible mater	ial) <u>03 BRICK</u>
		roof	08A ASPHALT/Shingle
Narrative Description (⊠ SEE	CONTINUIATION SHEET	other	COMPLETED)
	CONTINUATION SHEET	S, WHICH MOST BE	COMPLETED)
8. Statement of Significance  Applicable National Register Criteri   ☐ Yes ☐ No ☐ More Research R  ☐ Yes ☐ No ☐ More Research R  ☐ Yes ☐ No ☐ More Research R  ☐ Yes ☐ No ☐ More Research R	ecommended A P ecommended B P ecommended C P	roperty is associated wi roperty is associated wi roperty has distinctive a	

County Bre	<u>emer</u> averly	Address 124 2nd St.	<u>SE</u>				ı	Site Numbe District Numbe	er <u>09-00500</u> er
☐ A Ow for ☐ B Rei ☐ C Ab	onsiderations rned by a religious religious purposes moved from its orig irthplace or grave. emetery	s. ginal location.	□ F	A comm	emorative n 50 year	uilding, obj e property. es of age or			within the past
Areas of S	ignificance (Ente	er categories from instruction	ons)		ificant D				
02 ARCHIT	ECTURE			1936	truction dat		circa or e	stimated date	
29 SOCIAL	HISTORY; 26 C	OVERNMENT		Other 1950		luding renov	ration		
	National Register Crit	erion B is marked above)  Significance (⊠ SE	E CO	Archio Simo Builde Jam	on, Louis er es I. [or S	A., Ofc. o	s, Concre	vising Archite ete Engineeri UST BE CON	ng Co.
9. Major B	Bibliographical F	References							
Bibliograph	ıy 🛚 See continuat	tion sheet for citations of the	e books	, articles, a	nd other so	ources used	in preparir	ng this form	
10. Geogra									
Zone 1 3	Easting  See continuation she	Northing ——— eet for additional UTM refer	ences c	2 4	Zone —	Easting		Northi	ng  _
	Prepared By	70t for additional of fill foroi	011000 0						
name/title organizatio street & nu city or town	Jan Olive Full n Tallgrass Histo mber 2460 S. R n Iowa City	iverside Dr.				ate <u>IA</u>		date <u>2013</u> ephone <u>319</u> zip code <u>522</u>	-354-6722
ADDITION	AL DOCUMENT	ATION (Submit the follo	owing it	tems with	the compl	eted form)			
<ol> <li>Map: sh</li> <li>Site pla</li> <li>Photog curator needs to</li> </ol> □ See ☑ Phot	an: showing position traphs: represents of the negatives or to be provided below Roll/s Roll/s Roll/s continuation sheet tos/illustrations with	y's location in a town/city on of buildings and struct ative black and white phore color slides, a photo/caty on this particular investige sheet # lide sheet # tor attached photo & slice hout negatives are also in the sheet in	tures of otos. In Italog s Intory si Fra Fra Fra de cata in this s	n the site f the phot heet need ite: me/slot # me/slot # me/slot # ine/slot #	os are tak ds to be in  for list of ory file.	en as part ocluded with Da Da Da photo roll o	of a surve th the negate Taken ate Taken ate Taken or slide er	atives/slides a	
		PROPERTIES, INCL							
2. <b>Barn:</b> a. As b. Ap	ketch of the frame	st of structures and building /truss configuration in th oft showing the frame co the interior space arrang	e form	of drawin	g a typica g one side	ıl middle be	ent of the	barn.	g status)
		n Office (SHPO) Use							
	•	ppinion on National Re nated property or part	_	-			☐ More	Research Re	ecommended
Comments	:								

Date: \_

Evaluated by (name/title):

Site Number <u>09-00500</u>

#### Related District Number

# Iowa Site Inventory Form Continuation Sheet

Page	1

United States Post Office - Waverly	Bremer
Name of Property	County
124 2nd St. SE	Waverly
Address	City

### 7. Narrative

This post office building is located one-half block south of E. Bremer Avenue on the northwest corner of 2nd Street SE and 1st Ave SE. The building, which faces east, is one-story in height and has a raised basement. Its footprint dimensions are 64x54 ft. with a 50x21 foot dock addition at the rear. Construction commenced in May, 1936, and the building was put into service in early 1937.

In keeping with its Colonial Revival styling, the building's form suggests a central mass with attached, smaller "dependencies" on either side. The central mass is raised above the dependencies and has a gabled-end roof with pediment returns and fanlight windows that overlooks the flat roofs of the dependencies below. The foundation is concrete and the exterior walls are red brick with white masonry (stone, cast stone, or concrete) trim. Bricks are laid in a 5 to 1 common bond pattern, except under windows and in the brick arches where only headers are used. Also, a row of upright stretchers form the course immediately above the stone watertable. Window sills are masonry and window headers for the largest windows are formed by rows of vertical bricks alternating with a masonry keystone and two masonry voussoirs. Smaller windows have flat lintels of stretcher bricks.

With respect to the main mass, the east elevation is the primary façade and is divided into three bays by three recessed semicircular brickwork arches that hold the main entrance in the center and large windows on either side. Wide original granite steps (with modern metal banisters and a concrete wheelchair ramp) lead up to the modern glass door with a sidelight and transom. This door set is framed by a broken-pediment surround that appears to be wood. A modern canvas canopy overhangs the entrance. Each side archway contains 12/12 double hung sash windows. Above the façade arches, a wide frieze displays the building name: "UNITED STATES POST OFFICE WAVERLY IOWA 50677" (the zip code was added later).

The side dependencies are stepped back very slightly from the main mass. Each has a tall 9/9 double hung sash window on the east façade and two windows of this size on the end walls, plus three larger 12/12 windows. Near the roof on the dependencies is a masonry beltcourse and, above that, the parapet has a metal cap. A smokestack is located on the west side between the south dependency and the westside loading dock, which dock was added in 1950.

The post office was designed in-house by the Office of the Supervising Architect of the U.S. Treasury Department when Louis A. Simon was Supervising Architect. Under Simon's leadership, "the design of federal buildings...was described as a 'suitable bromide' to the exuberance of the French Renaissance promulgated by his predecessors. 'In its place, under Mr. Simon's guiding hand, came the more subdued, more sentimental architecture of the Italian Renaissance and the Colonial." The Post Office buildings in Philadelphia, Ohio (1927-1928) and Arlington, Virginia (Clarendon Branch, 1937) and, especially, the U.S. federal building in Amsterdam, New York (1935-1936) draw on the same design palette as the Post Office in Waverly (Antoinette J. Lee, *Architects to the Nation* [New York: Oxford University Press, 2000], 26-261).

The contractor was James S. Barnes (*Waverly Democrat*, 5/15/1936) or James I. Barns (Jeff S. Hagen, U.S. Postal Service, letter to Iowa State Historical Department, 5/3/1982). The Postal Service's 1982 information indicates Barnes was with the Concrete Engineering Company of Des Moines. Indeed, there was a Des Moines office of this larger, Kansas City-based company. (There was also a James I.

Iowa Department of Cultural Affairs State Historical Society of Iowa

Iowa Site Inventory Form Continuation Sheet

## Site Number <u>09-00500</u>

Related District Number

Page 2

United States Post Office - Waverly	Bremer
Name of Property	County
124 2nd St. SE	Waverly
Address	City

Barnes construction company owner from Logansport, Indiana, who engaged in post office building about the time the Waverly building was constructed [based on a Google search], however, the records of the Postal Service are deemed most reliable in this case.)

Construction began in 1936 and the building was formally dedicated March 16, 1937. Later that year, lowa City artist Mildred Pelzner, a former student of Grant Wood, was paid \$500 to paint a mural for the new post office. Titled "A Letter from Home in 1856," the mural is extant and has been recognized in both art-book publications on murals and a personal and professional biography of Mildred Pelzer.

Her mural (image below) depicts a figure of a young mother centered in the painting, flanked on her right by a tiny child reaching up toward her mother's hands. The child appears to be asking to be picked up but the mother is smiling down and concentrating on reading a letter she is holding in both hands. To the woman's left is a man who has barely stopped a team of horses pulling a single-row plow. The rolling hills of the lowa prairie form the background beyond the three figures. The mural is lively and suggests movement via the child's reaching posture, the uplifted corner of the woman's apron caught in a breeze, the billowing of the woman's cape, and the straining legs of her husband as he holds the team steady.

Pelzer (1889-1985) was born and raised in Montana. She met her future husband, long time University of Iowa history professor Louis Pelzer, when he was her history teacher at Montana State Teachers College (Bob Hibbs, *Historic Scenes by Mildred Pelzer, 1934* [no publisher but in association with the Johnson County Historical Society, 2009], 24). Pelzer and her husband relocated to Iowa City when Louis became affiliated with the university. Mildred became a "student and publicist" for Grant Wood and also took lessons from Marvin Cone. Eventually she would create over 400 paintings during her professional career. Among her best documented work is a series of eight murals for Iowa City's Hotel Jefferson. Little had been published about Mildred Pelzer or Iowa muralists of the New Deal era in 1982 when the Postal Service requested and received a determination of National Register *ineligibility* for the post office from the Iowa SHPO (see ISIF #09-00500). Today, however, there is good secondary literature to place Pelzer and her work, including her Waverly mural, in a larger context, and there is growing appreciation for these murals' significance in history and art (see Hibbs, *Historic Scenes*, and also Gregg R. Narber, *Murals of Iowa, 1886-2006* [Des Moines: The Iowan Books, 2012]).

### 8. Statement of Significance

The Waverly United State Post Office building is significant for its historical associations with the federal New Deal programs of the Great Depression and its Mildred Pelzer mural, which remains *in situ* high on the wall of the lobby. The building contributes to the historic eastside commercial district by reflecting the long-standing importance of the postal service to the town of Waverly. The post office in Waverly has occupied space in several East Bremer commercial buildings but this building marks the high water point of the postal service in this community. It is a very good example of the small-town, federally designed post office.

#### Related District Number

# **Iowa Site Inventory Form Continuation Sheet**

Page 3

United States Post Office - Waverly	Bremer
Name of Property	County
124 2nd St. SE	Waverly
Address	City

## 9. Major Bibliographical References - as noted in the text and as follows:

Field inspection/photograph – October 2010-2013.

County Assessor online property records.

Downtown History, Waverly Main Street, Waverly Chamber of Commerce website (http://wadg.waverlyia.com/downtown\_history.asp - 9/2011).

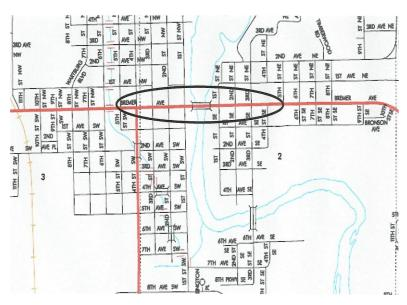
"History of the Buildings in the Main Street Area of Waverly, Iowa - West Side." Vol. 1. Information compiled in part for Main Street–Waverly survey, 1990. Waverly Public Library Collection, Waverly, Iowa.

"New Waverly Post Office To Be Dedicated March 16," Waterloo Daily Courier, March 2, 1937.

Also see accompanying report HADB# 09-029/ NRHP nomination

## 10. Additional Documents (City map and Sketch map)

NΥ



# Overall central city with entire survey area circled.

West side survey reported as HADB# 09-026.

<sup>&</sup>quot;To Paint Mural," Fayette County Leader, September 2, 1937.

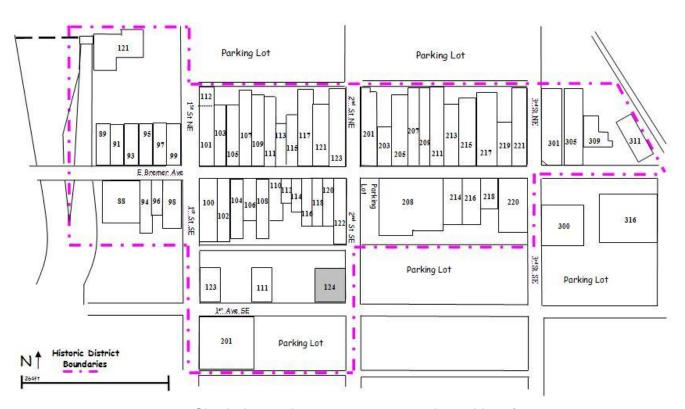
## Site Number **09-00500**

### Related District Number

# **Iowa Site Inventory Form Continuation Sheet**

Page 4

United States Post Office - Waverly	Bremer
Name of Property	County
124 2nd St. SE	Waverly
Address	City



Shaded area denotes property evaluated herein.


Site Number <u>09-00500</u>

### Related District Number

# **Iowa Site Inventory Form Continuation Sheet**

Page 5

United States Post Office - Waverly	Bremer
Name of Property	County
124 2nd St. SE	Waverly
Address	City





Historic Postcard, 1937 (author's collection) above; current photograph by author below.

Site Number <u>09-00500</u>

## Related District Number

# **Iowa Site Inventory Form Continuation Sheet**

Page 6

United States Post Office - Waverly	Bremer
Name of Property	County
124 2nd St. SE	Waverly
Address	City



"A Letter from Home in 1856" by Mildred Pelzer – located in the Waverly U.S. Post Office Taken from Hibbs, *Historic Scenes by Mildred Pelzer*, 1934 (2009)