State Historical Society of Iowa (November 2005)	Relationship: 🖂 C	cnown boundaries Contributing	(enter inventory no.) 09-00621 Noncontributing et unknown boundaries ☐ Listed ☐ De-listed ☐ NHL ☐ DOE
1. Name of Property			
historic name Knott, John and Bes	ssie, House		
other names/site number			
2. Location			
street & number 315 2 nd St NW city or town Waverly Legal Description: (If Rural) Townsl (If Urban) Subdivision Harmo 3. State/Federal Agency Certific	hip Name Tov n & LeValley Add.		county <u>Bremer</u> nge No. Section Quarter of Quarter Lot(s) <u>S 1/2 Lots 1 & 2</u>
4. National Park Service Certific			
5. Classification			
Category of Property (Check only of building(s) ☐ district ☐ site ☐ structure ☐ object	ne box) Number of Resou If Non-Eligible Properties Enter number of: buildings sites structure objects	perty If Elig Cont S <u>1</u>	erty gible Property, enter number of: ributing Noncontributing 1 buildings sites structures objects
Name of related project report or me Title Waverly's NW & SE Neighborhood 6. Function or Use			not part of a multiple property examination). Historical Architectural Data Base Number
Historic Functions (Enter categories	from instructions)	Current Function	ons (Enter categories from instructions)
01A Single Dwelling		01A Single Dwe	lling
01C05 Garage		01C05 Garage	
7. Description			
Architectural Classification (Enter	r categories from instructions)	Materials (Enter	categories from instructions)
09A02 Gable-Front-and-Wing		foundation	04 Stone (parged)
05D Queen Anne		walls (visible ma	iterial) <u>15B Vinyl</u>
		roof	08A Asphalt/Shingle
Narrative Description (⋈ SEE 8. Statement of Significance Applicable National Register Criteria			
	ecommended A P ecommended B P ecommended C P	roperty is associated roperty is associated roperty has distinction	d with significant events. d with the lives of significant persons. ve architectural characteristics. cant information in archaeology or history.

County City	Bremer Waverly	Address 315 2 nd St N	<u>W</u>					Number <u>09-00665</u> Number <u>09-00621</u>
□ A □ B □ C	Owned by a religious for religious purpose Removed from its or A birthplace or grave A cemetery	es. riginal location.	□ F	A comm	emorativ n 50 yea	e property.	ct, or structure.	ance within the past
Areas	of Significance (En	ter categories from instruction	ons)		ificant			
02 ARC	CHITECTURE			<u>1893</u> Other		check if circluding renovation	rca or estimated ion	d date
	cant Person e if National Register Cr	riterion B is marked above)		Arcl Archi	nitect/Bu fect	uilder		
				Build	er			
	ive Statement of or Bibliographical	Significance (⊠ SE References	E CO	NTINUA	TION SH	HEETS, WH	ICH MUST BE	COMPLETED)
		ation sheet for citations of the	e books	, articles, a	nd other s	ources used in	preparing this for	rm
	ographic Data							
Zone 1	erences (OPTIONAL) Easting	Northing ———		2	Zone	Easting		Northing
3				4	_			
11 For	See continuation straction	neet for additional UTM refer	ences c	or commen	S			
		en, Svendsen Tyler, Ind						
organiz street 8		averly, Historic Preserv		Commis		tate WI		9/2013 2 715/469-3300 2 54870
		TATION (Submit the follo	owina i	tems with			210 0000	<u>0-1070</u>
	LL PROPERTIES	(0				,		
2. Site 3. Pho curs nee	e plan: showing position to provide the negatives of the negatives of the provided belong the provided by the prov	rty's location in a town/city ion of buildings and struct tative black and white photor color slides, a photo/ca ow on this particular inve slide sheet # slide sheet # et or attached photo & slid ithout negatives are also	tures o otos. I Italog s ntory s Fra Fra Fra	n the site f the phot heet need ite: me/slot # me/slot # me/slot # alog sheed	os are tal	ken as part of ncluded with t Date Date Date	a survey for whethe negatives/sleetaken Taken Taken Taken	
FOR C	ERTAIN KINDS OF	PROPERTIES, INCL	UDE 1	HE FOL	LOWIN			
 Far Bar 	•	List of structures and building	gs, knov	vn or estim	ated year	built, and contr	ibuting or noncon	tributing status)
a. b.	A sketch of the fram A photograph of the	e/truss configuration in th loft showing the frame co of the interior space arran	nfigura	ation along	one side	e.		eet
		on Office (SHPO) Use						
Concur	with above survey	opinion on National Re unated property or part	egister	eligibilit	/: 🗌 Ye	s 🗌 No 🗀] More Resea	rch Recommended
Comme	ents:							
Evalua	ted by (name/title):						Date:	

State Historical Society of Iowa Site Number 09-00665

Iowa Site Inventory Form Related District Number 09-001

Continuation Sheet

Page 1

Knott, John and Bessie, House	Bremer
Name of Property	County
315 2 nd St NW	Waverly
Address	City

7. Description

This single-family house is estimated to have been built in 1893 according to Bremer County Assessor records. The house form and style are consistent with houses in Waverly built during the 1890s and early 1900s. The *Waverly Republican* of January 4, 1894 reported that John Knott built this home in the summer of 1893 at a cost of \$1,550, on land that he had purchased from Julian Ruddick for \$550. John and his new wife, Bessie Sitzer, moved into the home after their marriage on October 25, 1893. The 1899 city directory shows the couple residing at 311 Elm St. (3rd St NW). Together, these public records confirm a construction date of 1893.

This 2-story frame house is an example of a Queen Anne Style design using a variation of the Gable-Front-and-Wing form. The house has a parged stone foundation with narrow clapboard-style and fish-scale shingle style vinyl siding on the walls and in the gable peaks. Historic images show the synthetic materials are similar to the original wood shingle and clapboard siding. The main block of the house has an L-shaped plan with moderate-pitched pent gable ends. The front slope on the south wing extends over the 1-story enclosed porch tucked in the left-hand ell. A small gabled attic dormer is set well back on the front slope of the side-gable wing. The front porch has been modified into an enclosed screen porch with large screened panels above the closed balustrade that is clad in matching siding.

Fenestration throughout the house includes paired and single 1/1 double-hung windows of various sizes. On the first floor to the right of the porch, a pair of tall 1/1 double-hung windows are set in a rectilinear bay window that projects slightly from the first floor wall surface that is recessed below the upper level. Each of the pent gable peaks contains a pair of square fixed sash with a perimeter of square lights. The attic dormer has a pair of square single-light sash. Elsewhere, tall 1/1 double-hung windows are asymmetrically placed in singles and pairs.

A detached frame 1-story garage is located at the rear of the property southwest of the house. It has a moderate-pitched front-gable roof, double-bay overhead door, medium-width clapboard style vinyl siding and corner board trim. The building was constructed in 1920 according to Assessor records, which is consistent with Sanborn maps from 1915 and 1927. The garage is considered noncontributing because of modern day alterations including the overhead door and siding.

Alterations: siding (undated); porch modifications (undated); garage changes (undated).

8. Significance

The John and Bessie Knott House at 315 2nd St NW built in 1893 is an example of a Queen Anne Style, Gable-Front-and-Wing house form. The house qualifies for the National Register of Historic Places as a contributing resource to the historic district under Criterion C and the garage is considered noncontributing.

Iowa Site Inventory Form Continuation Sheet

Page 2

Knott, John and Bessie, House	Bremer
Name of Property	County
315 2 nd St NW	Waverly
Address	City

The story of the Knott House was researched and written by owner Mary Homan Meyer and appears below:

The *Waverly Republican* of January 4, 1894 reported that John Knott (1864-1932) built this home in the summer of 1893 at a cost of \$1,550, on land that he had purchased from Julian Ruddick for \$550. John and his bride Bessie Sitzer (1872-1940) moved into the home after their marriage on October 25, 1893. John had lived on Block 34 since about 1870 when his parents, Edward and Eliza Knott, built the house at the SE corner of the block (demolished after the flood of 2008).

The original home at 315 N Elm St contained seven rooms: a parlor, living room and dining room on the first floor, with three bedrooms above them on the second floor, and a kitchen that was a one-story projection on the back of the house. The house was lighted with gas and had no indoor plumbing. A three-room addition was constructed between 1915 and 1927 that included a bedroom




Photo taken about 1896

over the one-story kitchen, a back staircase next to the kitchen, and bathrooms on each floor next to the staircase. According to the Bremer County Assessor's website a two-car detached garage was also added in 1920.

John Knott and his brother Alfred worked with their father Edward in his horse importing and livery business at the SW corner of the Bremer Avenue bridge until it burned in a spectacular fire in 1904. John continued in the livery business with a stable at 309 N Elm St (just south of his home). On November 3, 1919, he and Bessie sold the home on Elm St for \$4,400 and moved with their four children to 416 2nd St SE (the former Edward Smalley residence). By that time John was an auto salesman.

The new owners were Herman and Georgetta Sohle. The 1920 Federal Census lists Herman and Georgetta living in the house with their son Earl, age 13, and two boarders, John and Rhinehart Albright. Herman and Rhinehart were ice cutters at an ice company and John was a grinder at a feed mill.

The Sohles sold the home to William and Bertha Kaiser on September 28, 1921 for \$5,000. Mr. Kaiser was the proprietor of an auto repair business. The Kaisers owned the home for less than six months.

Site Number 09-00665
Related District Number 09-001

Iowa Site Inventory Form Continuation Sheet

Page 3

Knott, John and Bessie, House	Bremer
Name of Property	County
315 2 nd St NW	Waverly
Address	City

Lena Homann, grandmother of the present owner, purchased the home on February 11, 1922, again for \$5,000. Mrs. Homann, a recent widow, had moved to Waverly from a farm in Douglas Township with her son Carl and widowed daughter Hilda Fischer. By 1930 Carl had married and moved away, and Lena and Hilda shared the home with three boarders. The second floor was later remodeled into two apartments. Lena and Hilda lived on the first floor and continued to offer the apartments for rent until 1964 when Mrs. Homann transferred the property to her son Carl.

After the death of Lena Homann in May of 1965 and a period of further remodeling, Carl Homan and his family moved into the home on April 15, 1966. A two-room apartment with bath had been created upstairs for Hilda Fischer, along with two bedrooms for the Homan children. Carl Homan (1900-1972) was the driver for Dr. W.A. Rohlf in the 1920s and 1930s and was later the x-ray technician at the Rohlf Memorial Clinic. He also served as Waverly's Fire Chief from 1930 to 1960. After his death in December of 1972, his widow, Kathleen Homan, continued to live in the home until her death in December of 2006. The house is now owned by their daughter, Mary Homan Meyer



Photo taken about 1896

Iowa Site Inventory Form Continuation Sheet

Page 4

Knott, John and Bessie, House	Bremer
Name of Property	County
315 2 nd St NW	Waverly
Address	City



315 N Elm St about 1896


John and Bessie Sitzer Knott with their son Edward in December 1895

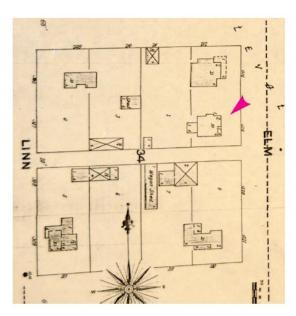


Iowa Site Inventory Form Continuation Sheet

Page 5

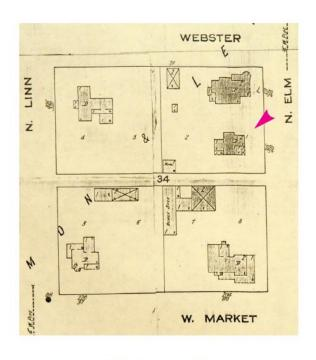
Knott, John and Bessie, House	Bremer
Name of Property	County
315 2 nd St NW	Waverly
Address	City



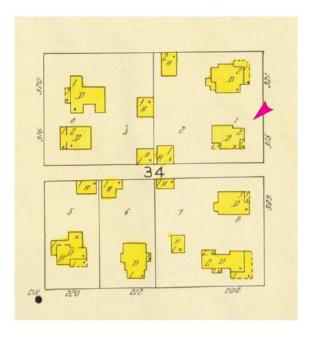


1894 Sanborn Map

1905 Sanborn Map







1927 Sanborn Map

Iowa Site Inventory Form Continuation Sheet

Page 6

Knott, John and Bessie, House	Bremer
Name of Property	County
315 2 nd St NW	Waverly
Address	City

9. Sources

Atlas of Bremer County, Iowa. Waverly, Iowa: Waverly Publishing Company, 1917.

Atlases of Bremer County. microfilm copies of atlases for 1875, 1894 and 1927, Waverly Public Library.

Bremer County History Book Committee. *Bremer County History, 1985.* Dallas, Texas: Taylor Publishing, 1985.

Grawe, Joseph F. *History of Bremer County, Iowa, Volumes I and II.* Chicago: S.J. Clarke Company, 1914.

History of Butler and Bremer Counties, Iowa. Springfield, Illinois: Union Publishing, 1883.

Meyer, Mary Homan. Research completed for 315 2nd St NW, January 2, 2013.

Sanborn Company Maps. New York: Sanborn Map Company, 1885, 1892, 1894, 1897, 1905, 1915, 1927, and 1927 updated to 1943.

Vertical file collection, Waverly Public Library.

Waverly building histories, miscellaneous bound volumes in reference collection, Waverly Public Library.

Waverly Business News Index (database), Waverly Public Library.

Waverly city directories, 1899 and 1913.

Waverly Heritage Days historical walking tour brochures for 1995, 1996, 1997, 1998, 1999 and 2000.

Waverly Historic Photo Collection, Waverly Public Library.

Waverly newspapers: Waverly Republican, January 4, 1894.

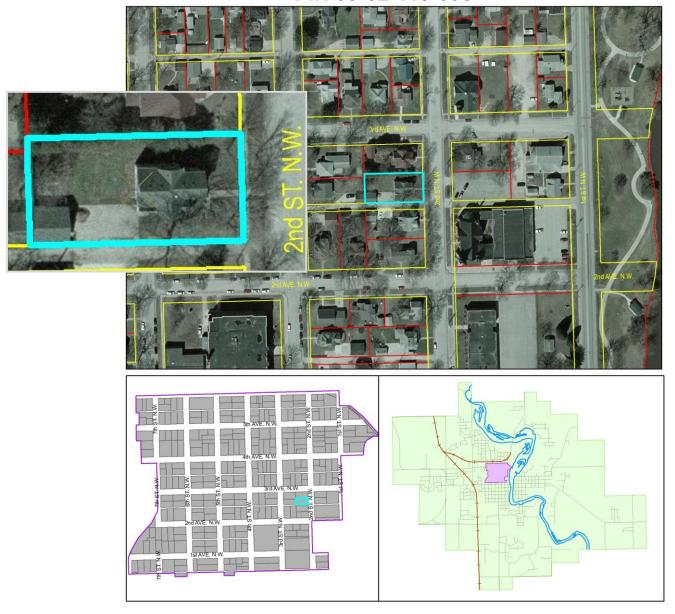
Iowa Site Inventory Form Continuation Sheet

Page 7

Knott, John and Bessie, House	Bremer
Name of Property	County
315 2 nd St NW	Waverly
Address	City

Site Map: Bremer County GIS Department, 12/2011.

315 2nd St NW PIN 09-02-110-006





Iowa Site Inventory Form Continuation Sheet

Page 8

Knott, John and Bessie, House	Bremer
Name of Property	County
315 2 nd St NW	Waverly
Address	City

Photographs: 315 2nd St NW, looking west and southwest, Marlys Svendsen, Svendsen Tyler, Inc., photographer, 11/15/2011.





Iowa Site Inventory Form Continuation Sheet

Page 9

Knott, John and Bessie, House	Bremer
Name of Property	County
315 2 nd St NW	Waverly
Address	City

Photograph: 315 2nd St NW, garage looking west, Marlys Svendsen, Svendsen Tyler, Inc., photographer, 11/15/2011.



Iowa Site Inventory Form Continuation Sheet

Page 10

Knott, John and Bessie, House	Bremer
Name of Property	County
315 2 nd St NW	Waverly
Address	City

Photographs: 315 2nd St NW, looking northwest and southwest, Justine Zimmer, IHSEMD, photographer, 4/23/2009.





Iowa Site Inventory Form Continuation Sheet

Page 11

Knott, John and Bessie, House	Bremer
Name of Property	County
315 2 nd St NW	Waverly
Address	City

Photograph: 315 2nd St NW, looking northwest and southwest, Justine Zimmer, IHSEMD, photographer, 4/23/2009.



Iowa Site Inventory Form Continuation Sheet

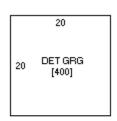
Page 12

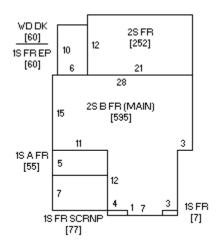
Knott, John and Bessie, House	Bremer
Name of Property	County
315 2 nd St NW	Waverly
Address	City

Additional Information:

Floor plan, 315 2nd St NW, Bremer County Assessor website; available at http://beacon.schneidercorp.com/PhotoEngine/Sketch.aspx?appid=330&keyvalue=0902110006&index=0&size=0; accessed 11/17/2012.







Sketch by www.camavision.com