State Historical Society of Iowa (November 2005)	State Inventory No. 09 Part of a district with Relationship: Contributes to a pote National Register Status 9-Digit SHPO Review & Non-Extant (enter y	known boun Contributing ential district s:(any that ap Compliance	idaries (enter in Noncontr with yet unknow oply) Listed	ibuting wn boundaries ☐ De-listed ☐ NHL ☐ □	OE
1. Name of Property					
historic name Hagemann, Harry a	nd Shirley, House				
other names/site number					
2. Location					
street & number 620 4th Ave NW city or town Waverly Legal Description: (If Rural) Towns (If Urban) Subdivision Harmo	n <u>& LeValley Add.</u> Bloo	ownship No. ck(s) <u>57</u>		/ <u>Bremer</u> Section Quarter of Qua 5 6 N to Section Line	rter
3. State/Federal Agency Certific					
4. National Park Service Certific5. Classification	ation [Skip this Section	7]			
Category of Property (Check only o	ne box) Number of Reso	urces within	Property		
	If Non-Eligible Pro Enter number of: building sites structure objects Total	gs res		perty, enter number of: Noncontributing buildings sites structures objects Total	
Name of related project report or more title Waverly's NW & SE Neighborhood 6. Function or Use				ical Architectural Data Base Numbe	
Historic Functions (Enter categories	from instructions)	Current F	unctions (Ente	er categories from instructions)	
01A03 Single Dwelling w/ attached	l garage	01A03 Sir	ngle Dwelling w	v/ attached garage	
7. Description					
Architectural Classification (Ente	categories from instructions)	Materials	(Enter categories	from instructions)	
10B Minimal Traditional		foundation	า <u>1</u>	0A Concrete Block	
		walls (visi	ble material) 0	5F Steel	
		roof	<u>0</u>	08A Asphalt/Shingle	
Narrative Description (⊠ SEE 8. Statement of Significance				,	
Applicable National Register Criteria ☐ Yes ☐ No ☐ More Research R	ecommended A ecommended B ecommended C	Property is ass Property is ass Property has c	sociated with sign sociated with the distinctive archite	=	ry.

County City	Bremer Waverly	Address 620 4 th Ave	<u>NW</u>				C	Site Number <u>09-00743</u> District Number <u>09-00621</u>
□ A □ B □ C	Owned by a religiou for religious purpose Removed from its on A birthplace or grave A cemetery	es. riginal location.	□ F	A comme	morative 50 year			ucture. significance within the past
Areas	of Significance (En	nter categories from instruction	ons)		ficant [
02 ARC	CHITECTURE			<u>1939</u>	-			stimated date
	cant Person te if National Register Cl	riterion B is marked above)		Archite	y, Bruc	ıilder e (Cedar∃	Rapids)	
		f Significance (⊠ SE	E CO	NTINUAT	ON SE	IEETS, WI	HICH ML	JST BE COMPLETED)
	or Bibliographical							
		ation sheet for citations of the	e books	, articles, ar	d other s	ources used	in preparin	g this form
	ographic Data ferences (OPTIONAL)							
Zone	• • • • • • • • • • • • • • • • • • • •	Northing			Zone	Easting		Northing
1				2				
3				4				
	☐ See continuation sl	heet for additional UTM refer	ences c	or comments				
11. For	m Prepared By	Toot for additional C fill follow	0000					
		en, Svendsen Tyler, Ind	D.					
		averly, Historic Preserv		Commiss	<u>ion</u>			date 9/2013
	k number <u>N3834 D</u>	eep Lake Road						ephone <u>715/469-3300</u>
	own <u>Sarona</u>					ate <u>WI</u>	Zi	ip code <u>54870</u>
		TATION (Submit the follo	owing i	tems with t	he compl	eted form)		
1. Ma ₁ 2. Site 3. Phe currence FOR C 1. Far 2. Bar a. b. c. State F	e plan: showing posite totographs: representator of the negatives of the seds to be provided below the seds to be provided below to be provided below the seds to be provided by the seds to be provid	or color slides, a photo/ca low on this particular inve /slide sheet # /slide sheet # /slide sheet # et or attached photo & slide ithout negatives are also in F PROPERTIES, INCLUTION List of structures and building te/truss configuration in the loft showing the frame con of the interior space arrang on Office (SHPO) Use	tures o otos. I talog s ntory s Fra Fra de cata in this: UDE 1 gs, know e form onfigura gemen e Only	n the site i f the photo heet need ite: Ime/slot # Ime/	s are takes to be in	cen as part of acluded with Dar Dar Dar photo roll of AS WEL Douilt, and contain middle be exercised by the containing of the containing o	of a surve the negate Taken te Taken te Taken or slide en tributing or nt of the b	tries. r noncontributing status) parn.
Commit	лно. <u> </u>							
Evalua	ted by (name/title):						_ Date:	

Iowa Site Inventory Form Continuation Sheet

Site Number <u>09-00743</u> Related District Number <u>09-001</u>

Page 1

Hagemann, Harry and Shirley, House	Bremer
Name of Property	County
620 4th Ave NW	Waverly
Address	City

7. Description

This single-family house is estimated to have been built in 1940 according to Bremer County Assessor records. The house form and style are consistent with houses in Waverly built during the 1940s and 1950s. A newspaper account for the building of this house appeared in the *Bremer County Independent* on April 26, 1939 discusses its planned construction and another account on September 27, 1939 describes its near completion. The date of 1939 appears to be accurate.

This 1½-story frame house is an example of a Minimal Traditional house form designed by architect Bruce McKay of Cedar Rapids. The house is located on a large double-lot parcel east of the Wartburg College campus. The house has a concrete block foundation with wide clapboard-style steel siding and cornerboard trim on the walls. The main body of the house has a moderate-pitched side-gabled with a shallow projecting front-gable wing on the east side. Three steeply pitched gabled attic dormers are on the front slope with their walls finished in smooth steel panels. The house has a small entrance porch tucked in the right hand ell with the roof formed by a continuation of the front slope. A single metal clad square column supports the roof and the deck is made of cast stone.

Fenestration includes widely spaced single double-hung windows with varied configurations. 6/9 windows are to the right of the front entrance and a single 1/1 window is in the front-gabled 1st floor wall with a 9-light octagonal window in the peak; the latter window replaces the original ocular window. The three dormers each have small 8/8 windows. On the east end, a sun-room/screen porch has a lower height side-gable roof. The walls feature floor-to-ceiling combination screen and louvered glass windows.

An exposed red brick chimney is on the east gable end. An attached garage is on the northwest corner with the overhead doors opening to 7th St NW. According to the Assessor's records, it was built in 1940 at the same time the house was constructed.

Alterations: steel siding (undated); window replacements (undated).

8. Significance

The Harry and Shirley Hagemann House at 620 4th Ave NW built in 1940 is an example of well-designed Minimal Traditional house form. The house qualifies for the National Register of Historic Places as a contributing resource to the historic district under Criteria A and C.

Harry Hagemann acquired this property through a series of quit claim deeds and a warranty deed in late 1937 and early 1938 from C.E. Hagemann, Charlie M°Roberts, F.J. Tippey and Henry A. Tippey. The 1939 telephone directory lists Harry and his wife Shirley, at a different address in 1939 and at 620 4th Ave NW in 1940. Harry Hageman was an attorney in partnership with F.P. Hagemann under the style "Hagemann and Hagemann." The couple held the house together until Harry's death and the settlement of his estate in 1977. Shirley sold the house to L. William and Joyce Ann Kehe in 1991 who passed it to Thomas and Linda Hansen the same year. In 1995 it passed to Dean and Debbie Renn, owners of the house in 2013.

Iowa Site Inventory Form
Continuation Sheet

Site Number <u>09-00743</u> Related District Number <u>09-001</u>

Page 2

Hagemann, Harry and Shirley, House	Bremer
Name of Property	County
620 4th Ave NW	Waverly
Address	City

Architect for the Hagemann House was (Gordon) Bruce McKay of Cedar Rapids. Other works by McKay listed on the National Register of Historic Places include the Robert and Esther Armstrong House, also known as "Pleasant Hill," built in 1933 at 370 34th St., SE. in Cedar Rapids. McKay was also selected by Herbert and Lou Henry Hoover to supervise the 1938 restoration of the Hoover family cottage and President Hoover's birthplace in West Branch (see a description of the restoration process in Edwin C. Bear's *The Hoover Houses and Community Structures, Historic Structures Report, Herbert Hoover National Historic Site, West Branch, Iowa*, Denver Service Center, National Park Service, November 30, 1971; available at: http://www.nps.gov/history/history/online_books/heho/hsr/chap1f.htm; accessed 3/8/2013). Bruce McKay made his initial contact with the Hoover family through, Grant Wood, a good friend and associate in Cedar Rapids. Wood had painted *The Birthplace of Herbert Hoover, West Branch, Iowa* in 1931. McKay and Hoover cooperated in designing several buildings during the 1920s and 1930s including "Pleasant Hill."

9. Sources

Atlas of Bremer County, Iowa. Waverly, Iowa: Waverly Publishing Company, 1917.

Atlases of Bremer County. microfilm copies of atlases for 1875, 1894 and 1927, Waverly Public Library.

Bremer County History Book Committee. *Bremer County History, 1985.* Dallas, Texas: Taylor Publishing, 1985.

Grawe, Joseph F. *History of Bremer County, Iowa, Volumes I and II.* Chicago: S.J. Clarke Company, 1914.

History of Butler and Bremer Counties, Iowa. Springfield, Illinois: Union Publishing, 1883.

Sanborn Company Maps. New York: Sanborn Map Company, 1885, 1892, 1897, 1905, 1915, 1927, and 1927 updated to 1943.

Vertical file collection, Waverly Public Library.

Waverly building histories, miscellaneous bound volumes in reference collection, Waverly Public Library.

Waverly city directories, 1899 and 1913.

Waverly Heritage Days historical walking tour brochures for 1995, 1996, 1997, 1998, 1999 and 2000.

Waverly Historic Photo Collection, Waverly Public Library.

Waverly newspapers: Bremer County Independent, 4/26/1939, insert p1,11.

Site Number <u>09-00743</u> Related District Number <u>09-001</u>

Iowa Site Inventory Form Continuation Sheet

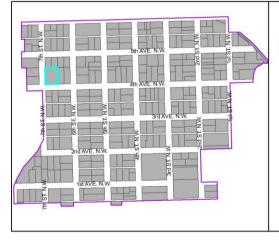
Page 3

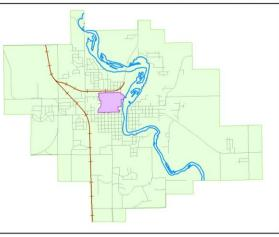
Hagemann, Harry and Shirley, House	Bremer
Name of Property	County
620 4th Ave NW	Waverly
Address	City

Site Map: Bremer County GIS Department, 12/2011.

620 4th Ave NW PIN 09-03-227-001









Site Number <u>09-00743</u> Related District Number <u>09-001</u>

Iowa Site Inventory Form Continuation Sheet

Page 4

Hagemann, Harry and Shirley, House	Bremer
Name of Property	County
620 4th Ave NW	Waverly
Address	City

Photographs: 608 4th Ave NW, looking northeast and north, Marlys Svendsen, IHSEMD, photographer, 11/3/2011.





Site Number $\underline{09-00743}$ Related District Number $\underline{09-001}$

Iowa Site Inventory Form Continuation Sheet

Page 5

Hagemann, Harry and Shirley, House	Bremer
Name of Property	County
620 4th Ave NW	Waverly
Address	City

Photograph: 620 4th Ave NW, looking north, Justine Zimmer, IHSEMD, photographer, 4/23/2009.



Site Number <u>09-00743</u> Related District Number <u>09-001</u>

Iowa Site Inventory Form Continuation Sheet

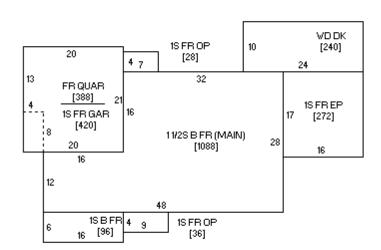
Page 6

Hagemann, Harry and Shirley, House	Bremer
Name of Property	County
620 4th Ave NW	Waverly
Address	City

Additional Information:

Floor plan, 620 4th Ave NW, Bremer County Assessor website; available at http://beacon.schneider.com/PhotoEngine/Sketch.aspx?appid=330&keyvalue=0903227001&index=0&size=0; accessed 3/7/2013.





Sketch by www.camavision.com