Site Inventory Form State Historical Society of Iowa (November 2005)	Relationship:  Contributes to a p	with known Contributed Contributed Control  Control  Control  Control  Control  Control  Control	boundaries (enter uting	nown boundaries ed	E
1. Name of Property					
historic name Bailey, Charles W.	and Cornelia, House				
other names/site number					
2. Location					
street & number 203 4 <sup>th</sup> St. NW city or town Waverly Legal Description: (If Rural) Towns  (If Urban) Subdivision Harmo  3. State/Federal Agency Certific  4. National Park Service Certific	n & LeValley Addition ation [Skip this Sec	Township Bloc		oty <u>Bremer</u> o. Section Quarter of Quarte  ot(s) <u>S 84' Lot 8</u>	
5. Classification		-			
Category of Property (Check only o  building(s) district site structure object	If Non-Eligible Enter number build sites	e Property of: dings s ctures ects		Property, enter number of:  g Noncontributing     buildings     sites     structures     _ objects     Total	
Name of related project report or martitle Waverly's NW & SE Neighborhood  6. Function or Use			Hist	t of a multiple property examination). torical Architectural Data Base Number 028	
Historic Functions (Enter categories	from instructions)	Curr	ent Functions (E	nter categories from instructions)	
01A Single Dwelling		<u>01A</u> :	Single Dwelling w	/ attached garage	
			_		
7. Description					
Architectural Classification (Ente	r categories from instruction	ns) <b>Mate</b>	rials (Enter categori	es from instructions)	
09A02 Gable-Front and Wing (2-st	ory)	found	dation	04 Stone	
		walls	(visible material)	15B Vinyl	
		roof		08A Asphalt/Shingle	
Narrative Description (⊠ SEE  8. Statement of Significance  Applicable National Register Criterion			CH MUST BE CO	,	
Applicable National Register Criteri  ☐ Yes ☐ No ☐ More Research R	ecommended A lecommended B lecommended C	Property Property Property	is associated with s is associated with t has distinctive arch		

County City	Bremer Waverly	Address 203 4 <sup>th</sup> St N	<u>W</u> _				Site Number <u>09-00745</u> District Number <u>09-00621</u>
□ A □ B □ C	Owned by a religiou for religious purpose Removed from its o A birthplace or grave A cemetery	es. riginal location.	□ F	A comm	emorative an 50 year	property.	ct, or structure. chieved significance within the past
	<b>of Significance</b> (Er	nter categories from instruction	ons)	Cons 190		<u>'e</u>	irca or estimated date ion
(Complet		riterion B is marked above)		Archi Build	er		
	ive Statement of or Bibliographical		E CO	NTINUA	HON SH	EETS, WHI	ICH MUST BE COMPLETED)
		ation sheet for citations of th	e books	articles a	and other so	ources used in	preparing this form
	ographic Data	duon chock for oldulone of the	o booko	, 41110100, 6		Jarooo acca iii	proparing the form
	rerences (OPTIONAL)						
Zone	Easting	Northing		0	Zone	Easting	Northing
1				2 4			<del></del>
3 <u> </u>		<del></del>		4			<del></del>
	☐ See continuation s	heet for additional UTM refer	rences c	or commen	ts		
11. For	m Prepared By						
		<u>en, Svendsen Tyler, In</u>					
		averly, Historic Preserv	/ation	Commis	<u>sion</u>		date <u>9/2013</u>
	k number N3834 D	eep Lake Road			- 1	- ( - \^/	telephone <u>715/469-3300</u>
	own <u>Sarona</u>	TATION				ate <u>WI</u>	zip code <u>54870</u>
		ITATION (Submit the foll	owing i	tems with	the compl	eted form)	
1. Map 2. Site 3. Pho cur nee  FOR C 1. Fai 2. Bai	e plan: showing position of the negatives add to be provided be Roll Roll Roll See continuation she Photos/illustrations w ERTAIN KINDS OF the firm:  A sketch of the fram	or color slides, a photo/callow on this particular invelocities sheet # /slide sheet # /slide sheet # /slide sheet # /stide sh	tures o otos. I atalog s intory s Fra Fra de cata in this s <b>UDE T</b> gs, know	n the site f the phot sheet nee ite: Ime/slot # Ime/slo	os are tak ds to be in  for list of tory file.  LOWING ated year b	en as part of included with the control of the cont	a survey for which the Society is to be the negatives/slides and the following  Taken Taken Taken Slide entries.
c. A sketch floor plan of the interior space arrangements along with the barn's exterior dimensions in feet.							
		ion Office (SHPO) Use					
	-	opinion on National Rognated property or part	_				More Research Recommended
Comm	,	gnated property or part	01 a 10	cany ues	ngrialeu (	aistrict.	
Johnni	JIII.						_

Evaluated by (name/title):\_\_\_ Date:

## **Iowa Site Inventory Form Continuation Sheet**

Site Number <u>09-00745</u> Related District Number <u>09-00621</u>

Page 1

Bailey, Charles W. and Cornelia, House	Bremer	
Name of Property	County	
203 4 <sup>th</sup> St NW	Waverly	
Address	City	

### 7. Description

This single-family house is estimated to have been built in 1900 according to Bremer County Assessor records. The house form and style are consistent with houses in Waverly built from the 1870s to the 1910s. The property was transferred from John Wagner to Henry M. Woodford, a carpenter, in 1875. This was not the Woodford residence, however, since Henry resided in northwest Waverly in Block 30, Lot 5 of the Harmon & LeValley Addition in the 1885 lowa Census and not at 203 4<sup>th</sup> St NW. It is possible that he served as the contractor for this house or the previous one at this site, however. In 1896, his widow Esther Woodford sold the property to Cornelia Bailey. The 1899 city directory shows Cornelia and her husband, Charles W. Bailey, residing elsewhere. A newspaper account from the *Bremer County Independent* on May 16, 1901 states the following: "Chas. Bailey is preparing to move the house now occupied by C.B. McCord on the lot just north of where it now stands, and will erect a nice house on the site of the old one." The old McCord House was moved north to 211 4<sup>th</sup> St NW. This would be consistent with Sanborn Maps for 1894, 1905 and 1915. By 1913, the city directory published that year list Charles and Cornelia Baily at 203 Locust St (4<sup>th</sup> St NW). Given this information it is likely that the house was built slightly after the Assessor's date. Ca. 1901 is a likely construction date.

This frame dwelling is an example of a vernacular Gable-Front and Wing house form. The Bruns House has a parged stone foundation with narrow clapboard-style vinyl siding. The front-gable section has a moderate-pitched roof with a pent gable and a similar sized gabled attic dormer facing south. The north wing has a lower pitched side gable roof with a broad gabled wall dormer facing east. Both wings have narrow eaves. The front porch fills the right-hand ell and has been enlarged and enclosed. It now has continuous single-light casement windows above the closed balustrade. Window openings may have been retained but the 1/1 double-hung window units are likely replacements. There are no feature windows.

An attached single-bay frame garage is located on the west side of the house. It is clad in matching vinyl clapboard siding and was original according to Assessor records.

Alterations: siding and windows, undated; garage, undated; porch enclosure.

### 8. Significance

The Charles W. and Cornelia Bailey House at 203 4<sup>th</sup> St NW was built in ca. 1896 and is an example of a variation of a common vernacular Gable-Front and Wing house form found in the Harmon & LeValley Historic District. The form features a gabled wall dormer on the side-gable wing. The house qualifies for the National Register of Historic Places as a contributing resource to the historic district under Criteria A and C.

According to property transfer records, the property was transferred from John Wagner to Henry M. Woodford, a carpenter, in 1875. As noted above, this was not the Woodford residence, since 1885 Census records show Henry and his family residing in Block 30, Lot 5 of the Harmon & LeValley Addition and not at 203 4<sup>th</sup> St NW. It is possible that he served as the contractor for this house, however. In 1896, his widow Esther Woodford sold the property to Cornelia Bailey. The 1899 city

## **Iowa Site Inventory Form Continuation Sheet**

Site Number <u>09-00745</u> Related District Number <u>09-00621</u>

#### Page 2

Bailey, Charles W. and Cornelia, House	Bremer
Name of Property	County
203 4 <sup>th</sup> St NW	Waverly
Address	City

directory shows Cornelia and her husband, Charles W., residing elsewhere. The May 16, 1901 edition of the *Bremer County Independent* identifies Charles Bailey as planning to build a house on the "site of moved house," suggesting that the current house was built at that time. By 1913, the couple was listed at 203 Locust St (4<sup>th</sup> St NW). Charles worked as a painter/decorator at the time. The same year, the couple sold off the north 40 feet of Lot 8 to Nona Bailey (family relationship unknown).

In 1920, the Baileys sold the property to Alfred Knott who apparently held it briefly for rental purposes. In 1923 he passed it to Henry Bahmeier. He and his wife Ada resided here until 1943 when it was transferred to George Wilkens. George and Gertie Wente resided here subsequently. The house remained in George's name until his estate passed it to Gertie Wente in 1972 and to Emil Wente in 1988.

### 9. Sources

Atlas of Bremer County, Iowa. Waverly, Iowa: Waverly Publishing Company, 1917.

Atlases of Bremer County. microfilm copies of atlases for 1875, 1894 and 1927, Waverly Public Library.

Bremer County History Book Committee. Bremer County History, 1985. Dallas, Texas: Taylor Publishing, 1985.

Bremer County Assessor's Office, property records.

Bremer County Auditor's Office, property transfer records.

Grawe, Joseph F. History of Bremer County, Iowa, Volumes I and II. Chicago: S.J. Clarke Company, 1914.

History of Butler and Bremer Counties, Iowa. Springfield, Illinois: Union Publishing, 1883.

Sanborn Company Maps. New York: Sanborn Map Company, 1885, 1892, 1897, 1905, 1915, 1927, and 1927 updated to 1943.

Vertical file collection, Waverly Public Library.

Waverly building histories, miscellaneous bound volumes in reference collection, Waverly Public Library.

Waverly Business News Index (database), Waverly Public Library.

Waverly city directories, 1899 and 1913; 1961.

Waverly Heritage Days historical walking tour brochures for 1995, 1996, 1997, 1998, 1999 and 2000.

Waverly Historic Photo Collection, Waverly Public Library.

Waverly newspapers: Bremer County Independent, 5/16/1901, p8c2.

Waverly telephone directories, 1924-1954.

# **Iowa Site Inventory Form Continuation Sheet**

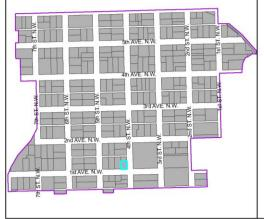
Page 3

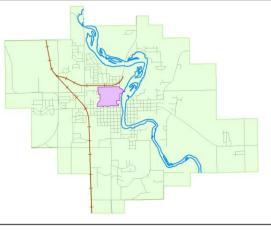
Bailey, Charles W. and Cornelia, House	Bremer
Name of Property	County
203 4 <sup>th</sup> St NW	Waverly
Address	City

Site Map: Bremer County GIS Department, 12/2011.

### 203 4th St NW PIN 09-03-243-009









# **Iowa Site Inventory Form Continuation Sheet**

Page 4

Bailey, Charles W. and Cornelia, House	Bremer
Name of Property	County
203 4 <sup>th</sup> St NW	Waverly
Address	City

**Photographs:** 203 4th St NW, looking west and northwest, Marlys Svendsen, Svendsen Tyler, Inc., photographer, 11/15/2011.





# **Iowa Site Inventory Form Continuation Sheet**

Page 5

Bailey, Charles W. and Cornelia, House	Bremer
Name of Property	County
203 4 <sup>th</sup> St NW	Waverly
Address	City

**Photographs:** 203 4th St NW, looking northwest and garage, looking north, Marlys Svendsen, Svendsen Tyler, Inc., photographer, 11/15/2011.





# **Iowa Site Inventory Form Continuation Sheet**

Page 6

Bailey, Charles W. and Cornelia, House	Bremer
Name of Property	County
203 4 <sup>th</sup> St NW	Waverly
Address	City

**Photographs:** 203 4th St NW, looking southwest and northwest, Justine Zimmer, IHSEMD, photographer, 4/23/2009.





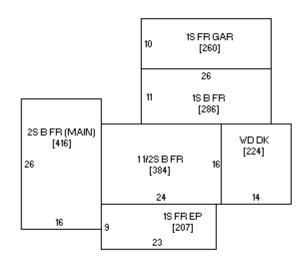
# **Iowa Site Inventory Form Continuation Sheet**

Page 7

Bailey, Charles W. and Cornelia, House	Bremer
Name of Property	County
203 4 <sup>th</sup> St NW	Waverly
Address	City

**Floor plan**, 203 4th St. NW, Bremer County Assessor website; available at http://beacon.schneidercorp.com/PhotoEngine/Sketch.aspx?appid=330&keyvalue=0903243009&index=0&size=0; accessed 3/07/2013.





Sketch by www.camavision.com