| Site Inventory Form State Historical Society of Iowa (November 2005) | Relationship: Contributes to a pot National Register State | h known boundaries (entail) Contributing | known boundaries sted |
|---|---|--|--|
| 1. Name of Property | | | |
| historic name Pape, Milton and Ro | ose, House | | |
| other names/site number | | | |
| 2. Location | | | |
| street & number 114 5 th Ave NW | | | |
| city or town Waverly | | | unty <u>Bremer</u> |
| Legal Description: (If Rural) Towns | nip Name T | ownship No. Range | No. Section Quarter of Quarter |
| (If Urban) Subdivision J.J. Sn | | Block(s) 7 | Lot(s) <u>6</u> |
| 3. State/Federal Agency Certific | | - | |
| 4. National Park Service Certific | ation [Skip this Section | n] | |
| 5. Classification | hand Number of Bose | ouroos within Proporty | |
| Category of Property (Check only o ⊠ building(s) | If Non-Eligible P | | Property, enter number of: |
| district | Enter number of: | | |
| ☐ site | buildin | | <u>1</u> buildings |
| structure structure | sites | | sites |
| ☐ object | structu | <u> </u> | structures |
| | objects | s <u>-</u> | objects 1 Total |
| | Total | ' <u>I</u> | <u>1</u> Total |
| Name of related project report or me Title Waverly's NW & SE Neighborhood | | F | part of a multiple property examination). Historical Architectural Data Base Number 19-028 |
| 6. Function or Use | | | |
| Historic Functions (Enter categories | from instructions) | Current Functions | (Enter categories from instructions) |
| 01A Single Dwelling | | 01A Single Dwelling | |
| | | 01C05 Garage | |
| | | | |
| 7. Description | | | |
| Architectural Classification (Ente | r categories from instructions) | Materials (Enter categ | ories from instructions) |
| 10B Minimal Traditional | | foundation | 10A Concrete/Block |
| | | walls (visible materia | al) 15B Synthetics/Vinyl |
| | | roof | 08A Asphalt/Shingle |
| | | other | |
| Narrative Description (⊠ SEE | CONTINUATION SHEE | | COMPLETED) |
| 8. Statement of Significance | | | , |
| Applicable National Register Criteri | | | |
| | | Property is associated with | - |
| ☐ Yes ☒ No ☐ More Research R☒ Yes ☐ No ☐ More Research R | | | n the lives of significant persons. |
| ☐ Yes ☐ No ☐ More Research R | | Property has distinctive an Property yields significant | information in archaeology or history. |

| County City | Bremer Waverly | Address 114 5 th Ave | <u>NW</u> | | | | Site Number <u>09-00771</u> District Number <u>09-00621</u> |
|----------------------------------|--|--|--|--|--|--|---|
| □ A □ B □ C | Owned by a religiou for religious purpose Removed from its of A birthplace or grave A cemetery | es. riginal location. | □F | A comm | emorative an 50 year | property. | ct, or structure. |
| | of Significance (Er <u>CHITECTURE</u> | nter categories from instruction | ons) | Cons 1955 Other | | e ☑ check if cir luding renovati | rca or estimated date ion |
| | cant Person e if National Register C | riterion B is marked above) | | Arcli Archi Build | | ilder | |
| 9. Maj | or Bibliographical | References | | | | | ICH MUST BE COMPLETED) |
| | | ation sheet for citations of th | e books | , articles, a | and other so | ources used in | preparing this form |
| | ographic Data erences (OPTIONAL) | | | | | | |
| Zone 1 3 | | Northing | | 2 4 | Zone — — | Easting | Northing |
| | ☐ See continuation s | heet for additional UTM refer | rences o | r commen | ts | | |
| 11. For | m Prepared By | | | | | | |
| organiz street & city or t | ation <u>for City of W</u> number <u>N3834 D</u> own <u>Sarona</u> | | vation | | sta | ate <u>WI</u> | date <u>9/2012</u> telephone <u>715/469-3300</u> zip code <u>54870</u> |
| | | TATION (Submit the following | owing it | tems with | the compl | eted form) | |
| 1. Map 2. Site 3. Pho curs nee | e plan: showing posite plan: representator of the negatives add to be provided be Roll. Roll. Roll. See continuation she Photos/illustrations w ERTAIN KINDS OF TIME Plant & District: (1) | or color slides, a photo <i>l</i> callow on this particular inversible sheet #/slide sheet #/slide sheet # et or attached photo & slighthout negatives are also F PROPERTIES, INCL | itures of lotos. If atalog s entory s Fra Fra Fra ide cata in this s | n the site f the phot heet need ite: me/slot # me/slot # me/slot # ilog sheed site inven THE FOL | os are tak ds to be in t for list of tory file. LOWING | en as part of cluded with the Date Date photo roll or se | a survey for which the Society is to be he negatives/slides and the following Taken Taken Taken Taken Slide entries. |
| a. b. | A sketch of the fram A photograph of the | ne/truss configuration in the loft showing the frame confithe interior space arran | onfigura | ation along | g one side |). | |
| | | on Office (SHPO) Use | | | | | |
| Concur | with above survey | | egister | eligibilit | y: 🗌 Yes | S No | More Research Recommended |
| Comme | ents: | | | | | | |

Date:

Evaluated by (name/title):

Iowa Site Inventory Form Continuation Sheet

Site Number <u>09-00771</u> Related District Number 09-00621

Page 1

| Pape, Milton and Rose, House | Bremer |
|------------------------------|---------|
| Name of Property | County |
| 114 5 th Ave NW | Waverly |
| Address | City |

7. Description

This single-family house is estimated to have been built in 1955 according to Bremer County Assessor records. The house form and style are consistent with houses in Waverly built during the 1950s and early 1960s. The address was not listed in the 1954 telephone directory but was listed in the 1955 under Milton Pape. Property transfer records show Pape acquiring the property in 1951 from the American Lutheran Church. When the Sanborn Map was updated in June 1952, the house had not been built. A construction date of 1955 appears to be consistent with public records.

This 1-story frame house is an example of a Minimal Traditional or Ranch/Rambler house form. The house has a smooth concrete block foundation with narrow clapboard-style vinyl siding on the walls and channel-cut vinyl siding in the gable ends (all added 1999). A low-pitched intersecting gable roof has moderate width eaves and no eaves on the shallow projecting wing on the west end. The entrance opening is recessed on the right side of the projecting wing. It retains its original slab door with square lights vertically stacked. Fenestration is a mix of original and replacement sash. Original sashes include 1/1 double-hung window units. A bowed window with four vertical fixed and casement windows on the front façade is likely a replacement of a Chicago window group (1/1 double-hung windows flanking a square single-light).

A detached frame double-bay garage was completed in 1999 according to Assessor's records and owner information, and is located at the rear of the property parallel to the alley. The building has a low-pitched front-gable roof with the overhead door at the west gable end.

Alterations: vinyl siding and all new windows (1999).

8. Significance

The Milton and Rose Pape House at 114 5th Ave NW built in ca. 1955 is an example of a Minimal Traditional or Ranch/Rambler house form from the post-World War II period. It is typical of several other similar housing examples built during the 1950s residential construction boom after the war in this neighborhood. The house qualifies for the National Register of Historic Places as a contributing resource to the historic district under Criterion C.

Property transfer records show Milton Pape acquiring this vacant lot in 1951 from the American Lutheran Church. When the Sanborn Map was updated in June 1952, the house had not yet been built. When the 1954 telephone directory was published Milton and his wife Rose were residing at a different address. The following year they were listed at 114 5th Ave NW. Milton worked as a proofreader for the Waverly Publishing Company when they were living at this house. In 1988, the house passed to Delores Bourke, the current owner.

Site Number <u>09-00771</u>
Related District Number 09-00621

Iowa Site Inventory Form Continuation Sheet

Page 2

| Pape, Milton and Rose, House | Bremer |
|------------------------------|---------|
| Name of Property | County |
| 114 5 th Ave NW | Waverly |
| Address | City |

9. Sources

Atlas of Bremer County, Iowa. Waverly, Iowa: Waverly Publishing Company, 1917.

Atlases of Bremer County. microfilm copies of atlases for 1875, 1894 and 1927, Waverly Public Library.

Bremer County History Book Committee. *Bremer County History, 1985.* Dallas, Texas: Taylor Publishing, 1985.

Grawe, Joseph F. *History of Bremer County, Iowa, Volumes I and II.* Chicago: S.J. Clarke Company, 1914.

History of Butler and Bremer Counties, Iowa. Springfield, Illinois: Union Publishing, 1883.

Neighborhood Historic Questionnaire, completed by Delores Bourke, property owner, 2011.

Sanborn Company Maps. New York: Sanborn Map Company, 1885, 1892, 1897, 1905, 1915, 1927, and 1927 updated to 1943.

Vertical file collection, Waverly Public Library.

Waverly building histories, miscellaneous bound volumes in reference collection, Waverly Public Library.

Waverly city directories, 1899 and 1913.

Waverly Heritage Days historical walking tour brochures for 1995, 1996, 1997, 1998, 1999 and 2000.

Waverly Historic Photo Collection, Waverly Public Library.

Site Number <u>09-00771</u> Related District Number <u>09-00621</u>

Iowa Site Inventory Form Continuation Sheet

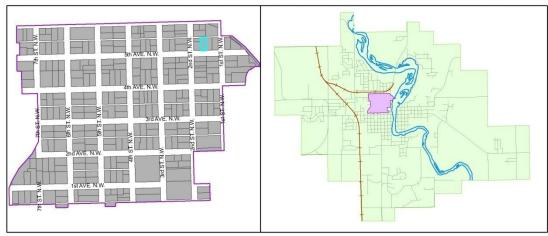
Page 3

| Pape, Milton and Rose, House | Bremer |
|------------------------------|---------|
| Name of Property | County |
| 114 5 th Ave NW | Waverly |
| Address | City |

Site Map: Bremer County GIS Department, 12/2011.

114 5th Ave NW PIN 05-35-362-006







Site Number <u>09-00771</u> Related District Number <u>09-00621</u>

Iowa Site Inventory Form Continuation Sheet

Page 4

| Pape, Milton and Rose, House | Bremer |
|------------------------------|---------|
| Name of Property | County |
| 114 5 th Ave NW | Waverly |
| Address | City |

Photographs: 114 5th Ave NW, looking north and northwest, Marlys Svendsen, photographer, 11/3/2011.







Iowa Site Inventory Form Continuation Sheet

Page 5

| Pape, Milton and Rose, House | Bremer |
|------------------------------|---------|
| Name of Property | County |
| 114 5 th Ave NW | Waverly |
| Address | City |

Photographs: 114 5th Ave NW, door and window details, Marlys Svendsen, IHSEMD, photographer, 11/3/2011.







Site Number <u>09-00771</u> Related District Number <u>09-00621</u>

Iowa Site Inventory Form Continuation Sheet

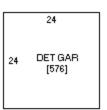
Page 6

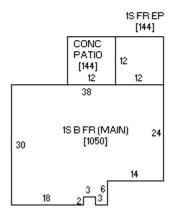
| Pape, Milton and Rose, House | Bremer |
|------------------------------|---------|
| Name of Property | County |
| 114 5 th Ave NW | Waverly |
| Address | City |

Additional Information:

Floor plan, 114 5th Ave NW, Bremer County Assessor website; http://beacon.schneidercorp.com/PhotoEngine/Sketch.aspx?appid=330&keyvalue=0535362006&index =0&size=0; accessed 10/04/2012.







Sketch by www.camavision.com