State Historical Society of Iowa (November 2005)	State Inventory No. 0 Part of a district wit Relationship: Contributes to a po National Register State 9-Digit SHPO Review Non-Extant (enter	h known b Contribut tential dist us:(any tha & Complia	oundaries (ente ting	ntributing nown boundar ed) <u>09-00621</u> ies
1. Name of Property					
historic name Cook, Julia J., Hous	se				
other names/site number					
2. Location					
street & number 303 6 th St NW city or town Waverly Legal Description: (If Rural) Towns (If Urban) M.N. LeValley Add.	<u> </u>	ownship N] vicinity, cou No. Range N —— (s) <u>59</u>	lo. Section	Quarter of Quarter
3. State/Federal Agency Certific					
4. National Park Service Certific	ation [Skip this Section	on]			
5. Classification	Normals are of Dag		thin Duament.		
Category of Property (Check only o	Number of Res If Non-Eligible P Enter number of buildir sites structu object Total	roperty : igs ures		Property, entering Noncont	
Name of related project report or metaltie Waverly's NW & SE Neighborhood 6. Function or Use			His		operty examination). al Data Base Number
Historic Functions (Enter categories	from instructions)	Curre	nt Functions (E	nter categories fr	om instructions)
01A03 Single Dwelling		<u>01A03</u>	Single Dwelling	1	
		<u>01C05</u>	<u>Garage</u>		
7. Description					
Architectural Classification (Ente	r categories from instructions)	Mater	ials (Enter categor	ies from instruction	ons)
09A09 Cross-Gabled Roof (2-story	<u>'</u>	founda	ation	04 Stone	
		walls	(visible material)	02A Wood/V	<u>Veatherboard</u>
		roof		08A Asphalt	/Shingle
Narrative Description (⊠ SEE 8. Statement of Significance	CONTINUATION SHEE	other ETS, WHIC	CH MUST BE CO	OMPLETED)	
Applicable National Register Criteria ☐ Yes ☐ No ☐ More Research R	ecommended A ecommended B ecommended C	Property is Property is Property h	s associated with a sassociated with as distinctive arch	significant even the lives of sign nitectural charac	ts. ificant persons.

County Bremer Address 303 6 th St I		Number <u>09-00826</u> Number <u>09-00621</u>
Criteria Considerations ☐ A Owned by a religious institution or used for religious purposes. ☐ B Removed from its original location. ☐ C A birthplace or grave. ☐ D A cemetery	 ☐ E A reconstructed building, object, or structure. ☐ F A commemorative property. ☐ G Less than 50 years of age or achieved signification 50 years. 	cance within the past
Areas of Significance (Enter categories from instruc 02 ARCHITECTURE	ctions) Significant Dates Construction date 1894	d date
Significant Person (Complete if National Register Criterion B is marked above) Builder Architect/Builder Architect Builder		
	SEE CONTINUATION SHEETS, WHICH MUST BI	E COMPLETED)
9. Major Bibliographical References		
10. Geographic Data	the books, articles, and other sources used in preparing this for	DIIII
UTM References (OPTIONAL)		
Zone Easting Northing	Zone Easting	Northing
1	2	
3	4	
See continuation sheet for additional UTM ref	ferences or comments	
11. Form Prepared By		
name/title Marlys Svendsen, Svendsen Tyler, I		0/0040
organization for City of Waverly, Historic Prese		e <u>9/2013</u>
street & number N3834 Deep Lake Road city or town Sarona		e <u>715/469-3300</u> e 54870
ADDITIONAL DOCUMENTATION (Submit the fo		C <u>04070</u>
FOR ALL PROPERTIES	onowing items with the completed form)	
 Map: showing the property's location in a town/city or township. Site plan: showing position of buildings and structures on the site in relation to public road(s). Photographs: representative black and white photos. If the photos are taken as part of a survey for which the Society is to be curator of the negatives or color slides, a photo/catalog sheet needs to be included with the negatives/slides and the following needs to be provided below on this particular inventory site:		
 a. A sketch of the frame/truss configuration in the form of drawing a typical middle bent of the barn. b. A photograph of the loft showing the frame configuration along one side. c. A sketch floor plan of the interior space arrangements along with the barn's exterior dimensions in feet. 		
State Historic Preservation Office (SHPO) Us	-	
Concur with above survey opinion on National F This is a locally designated property or part	· · · — — —	arch Recommended
Comments:		

Date: __

Evaluated by (name/title):

Iowa Site Inventory Form Continuation Sheet

Site Number <u>09-00826</u> Related District Number <u>09-00621</u>

Page 1

Cook, Julia, House	Bremer
Name of Property	County
303 6 th St NW	Waverly
Address	City

7. Description

This single-family house is estimated to have been built in 1894 according to Bremer County Assessor records. The house form is typical of large houses built in Waverly from the 1890s through the early 1900s. Bremer County Property Transfer Records show Hattie Burke selling the lots in Block 59 of M. N. LeValley's Addition in 1899 to Julia Cook, possibly her mother. The 1899 city directory shows Julia residing there. The house appears on the 1894 Sanborn Map. Therefore, a construction date of ca. 1894 is consistent with public records for this property.

This 2-story frame house is an example of a vernacular Cross-Gabled Roof house form. The house has a parged stone foundation with medium-width wood clapboard-style siding and cornerboard trim on the lower walls; fish scale shingles are in the gable peaks. The house has a moderate pitched intersecting gable roof with broad gable ends lined by dentiled cornices edges and with returning cornices. A small L-shaped entrance porch is at the northeast corner with a flat roof and square-cut wood shingles on the short mansard edge. Square half-columns at the corners rest on the clapboard clad closed balustrade. The porch has a rock foundation (non-original). The rear wing has a porch extending along the south façade with narrow posts set along the front edge with no balustrade. The roof is an extension of the side gabled slope.

Fenestration includes single, paired and grouped 1/1 double-hung windows with dentiled edges on crown moldings. A large rectangular bay window on the south façade has a flat roof with a short mansard edge clad in square-cut wood shingles. A band of panels is set beneath dentiled molding courses. Tall and narrow 1/1 double-hung windows line the walls. An ocular keystoned window is centered on the south façade, second floor. Tall 1/1 windows are centered beneath the gable peaks. A detached double-bay front-gable garage is at the rear opening onto 3rd Ave NW; it was built in 2002 according to Assessor records.

Alterations: garage (2002); porch foundation, balustrade and posts (undated).

8. Significance

The Julia J. Cook House at 303 6th St NW was built in ca. 1894 and is an example of a vernacular Cross-Gabled Roof house form. The house qualifies for the National Register of Historic Places as a contributing resource to the historic district under Criteria A and C.

Property transfer records show Hattie Burke and her husband transferring this house to Julia J. Cook, a widow, in 1899. Julia had three daughters including, Ruth, Hattie and Elma, who resided with her mother at this address in 1899 while working as a teacher. The house remained in Julia's ownership until 1938 when it was transferred by referee's deed to A. (August) and Ottilie Matthias. August was a minister who died in 1953 and his wife, Ottilie, was still residing here in 1957.

9. Sources

Atlas of Bremer County, Iowa. Waverly, Iowa: Waverly Publishing Company, 1917.

Related District Number 09-00621

Site Number 09-00826

Iowa Site Inventory Form Continuation Sheet

Page 2

Cook, Julia, House	Bremer
Name of Property	County
303 6 th St NW	Waverly
Address	City

Atlases of Bremer County. Microfilm copies of atlases for 1875, 1894 and 1927, Waverly Public Library.

Bremer County History Book Committee. *Bremer County History, 1985.* Dallas, Texas: Taylor Publishing, 1985.

Grawe, Joseph F. *History of Bremer County, Iowa, Volumes I and II.* Chicago: S.J. Clarke Company, 1914.

History of Butler and Bremer Counties, Iowa. Springfield, Illinois: Union Publishing, 1883.

Property Transfer Records, Bremer County Auditor's Office.

Sanborn Company Maps. New York: Sanborn Map Company, 1885, 1892, 1897, 1905, 1915, 1927, and 1927 updated to 1943.

Vertical file collection, Waverly Public Library.

Waverly building histories, miscellaneous bound volumes in reference collection, Waverly Public Library.

Waverly Business News Index (database), Waverly Public Library.

Waverly city directories, 1899 and 1913.

Waverly Heritage Days historical walking tour brochures for 1995, 1996, 1997, 1998, 1999 and 2000.

Waverly Historic Photo Collection, Waverly Public Library.

Waverly Newspapers.

Iowa Site Inventory Form Continuation Sheet

Page 3

Cook, Julia, House	Bremer
Name of Property	County
303 6 th St NW	Waverly
Address	City

Site Map: Bremer County GIS Department, 12/2011.

303 6th St NW PIN 09-03-237-007





Iowa Site Inventory Form Continuation Sheet

Page 4

Cook, Julia, House	Bremer
Name of Property	County
303 6 th St NW	Waverly
Address	City

Photographs: 303 6th St NW, looking northwest and west, Marlys Svendsen, Svendsen Tyler, Inc., photographer, 11/16/2011.





Iowa Site Inventory Form Continuation Sheet

Page 5

Cook, Julia, House	Bremer
Name of Property	County
303 6 th St NW	Waverly
Address	City

Photograph: 303 6th St NW, looking southwest and gable end, looking south, Marlys Svendsen, Svendsen Tyler, Inc., photographer, 11/16/2011.






Iowa Site Inventory Form Continuation Sheet

Page 6

Cook, Julia, House	Bremer
Name of Property	County
303 6 th St NW	Waverly
Address	City

Photograph: 303 6th St NW, looking north and garage, looking west, Marlys Svendsen, Svendsen Tyler, Inc., photographer, 11/16/2011.





Iowa Site Inventory Form Continuation Sheet

Page 7

Cook, Julia, House	Bremer
Name of Property	County
303 6 th St NW	Waverly
Address	City

Photographs: 303 6th St NW, looking northwest, Justine Zimmer, IHSEMD, photographer, 4/24/2009.





Iowa Site Inventory Form Continuation Sheet

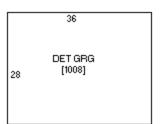
Page 8

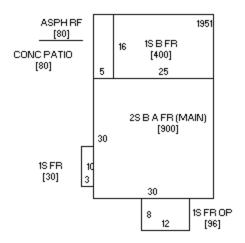
Cook, Julia, House	Bremer
Name of Property	County
303 6 th St NW	Waverly
Address	City

Additional Information:

Floor plan, 303 6th St NW, Bremer County Assessor website; available at http://beacon.schneidercorp.com/PhotoEngine/Sketch.aspx?appid=330&keyvalue=0903237007&index=0&size=0; 6/17/2013.







Sketch by www.camavision.com