Site Inventory Form State Historical Society of Iowa (November 2005)	State Inventory No. 09-00853       Image: New Image: Supplemental         Image: Part of a district with known boundaries (enter inventory no.) 09-00962         Relationship: Image: Contributing Image: Noncontributing         Image: Contributes to a potential district with yet unknown boundaries         National Register Status: (any that apply) Image: Listed Image: Delisted Image: NHL Image: Organize (R&C) Number         9-Digit SHPO Review & Compliance (R&C) Number         Image: Non-Extant (enter year)					
1. Name of Property						
historic name Boettcher, Julius and	<u>I Emilie, House</u>					
other names/site number Grawe, C	Carl and Mary, H	louse				
2. Location						
street & number <u>419 1<sup>st</sup> St SE</u> city or town <u>Waverly</u> Legal Description: (If Rural) Townsh			nship	No. Range No		Quarter of Quarter
(If Urban) Subdivision <u>Original</u> 3. State/Federal Agency Certifica		lock(s) FR	<u>7</u>	Lot(s) <u>S 48.5' 4 &amp;</u>	UNIDIVIDED	<u>) 1/2 INT N 6' S 54.5'</u>
4. National Park Service Certifica						
5. Classification						
Category of Property (Check only on building(s) district site structure object	If Non-Eli Enter nur — — — —	igible Prop nber of: buildings sites structures objects Total	erty	If Eligible P Contributing 1 — — — 1	1 — — 1	tributing buildings sites structures objects Total
Title Waverly's NW & SE Neighborhoods				Hist		ral Data Base Number
6. Function or Use			_			
Historic Functions (Enter categories f	rom instructions)		Curr	ent Functions (Er	nter categories fr	om instructions)
01A Single Dwelling			01A Single Dwelling			
01C05 Garage			01C05 Garage			
7. Description						
Architectural Classification (Enter	categories from inst	ructions)	Mate	erials (Enter categorie	es from instruction	ons)
			foundation		04 Stone (pa	arged)
			walls	s (visible material)	05E Metal/A	luminum
			roof		08A Asphalt	/Shingle
Narrative Description (⊠ SEE 0 8. Statement of Significance	CONTINUATION	N SHEETS	othe 5, WH		MPLETED)	
Applicable National Register Criteria	(Mark "x" represent	ting your opir	nion of	eligibility after applying	relevant Nation	al Register criteria)
<ul> <li>Yes □ No □ More Research Recommended</li> <li>Yes □ No □ More Research Recomme</li></ul>				ts. ificant persons. cteristics.		

County City	<u>Bremer</u> Waverly	Address <u>419 1<sup>st</sup> St SI</u>	<u>E</u>					umber <u>09-00853</u> umber <u>09-00962</u>
□ A □ B □ C	<b>Considerations</b> Owned by a religious for religious purposes Removed from its ori A birthplace or grave A cemetery	s. ginal location.	🗌 F	A comm	emorativ n 50 yea	building, object e property. Irs of age or ac		nce within the past
Areas o	of Significance (Ent	er categories from instruction	ons)		ificant			
02 ARC	HITECTURE			1888	<u> </u>		ca or estimated on	date
Significant Person (Complete if National Register Criterion B is marked above)			Architect/Builder Architect					
Narrati	ve Statement of	Significance (X SE						
	or Bibliographical	· · ·						
	• •	tion sheet for citations of the	e books,	, articles, a	nd other s	sources used in	preparing this form	1
	graphic Data							
UTM Refe Zone	erences (OPTIONAL) Easting	Northing			Zone	Easting	^	lorthing
1	Lasung	Noruning		2	Zone	Lasung	,	withing
3				4	_		-	
	See continuation sh	eet for additional UTM refer	ences o	r commen	s			
11. Forr	n Prepared By							
name/tit	le Marlys Svendse	n, Svendsen Tyler, Ind	<u>c.</u>					
		averly, Historic Preserv	ation (	Commis	<u>sion</u>			<u>9/2012</u>
	number N3834 De	ep Lake Road						715/469-3300
	own <u>Sarona</u>					tate <u>WI</u>	zip code	<u>54870</u>
		<b>FATION</b> (Submit the follo	owing it	ems with	the comp	oleted form)		
1. Map 2. Site 3. Pho cura need P FOR CE 1. Farr 2. Barr a. b. c. State Hi Concur ☐ Thu	plan: showing position tographs: represent tor of the negatives of ds to be provided below Roll/s Roll/s Bee continuation shee Photos/illustrations wite ERTAIN KINDS OF Instead & District: (Len: A sketch of the frame A photograph of the I A sketch floor plan of istoric Preservation with above survey of is is a locally design	ty's location in a town/city on of buildings and struct sative black and white ph or color slides, a photo/ca ow on this particular inves- slide sheet #	tures or otos. If atalog sl ntory si Fran Fran <i>Fran</i> <i>tran</i> <i>tran</i> <i>tran</i> <i>tran</i> <i>tran</i> <i>tran</i> <i>tran</i> <i>tran</i> <i>tran</i> <i>tran</i> <i>tran</i> <i>tran</i> <i>tran</i> <i>tran</i> <i>tran</i> <i>tran</i> <i>tran</i> <i>tran</i> <i>tran</i> <i>tran</i> <i>tran</i> <i>tran</i> <i>tran</i> <i>tran</i> <i>tran</i> <i>tran</i> <i>tran</i> <i>tran</i> <i>tran</i> <i>tran</i> <i>tran</i> <i>tran</i> <i>tran</i> <i>tran</i> <i>tran</i> <i>tran</i> <i>tran</i> <i>tran</i> <i>tran</i> <i>tran</i> <i>tran</i> <i>tran</i> <i>tran</i> <i>tran</i> <i>tran</i> <i>tran</i> <i>tran</i> <i>tran</i> <i>tran</i> <i>tran</i> <i>tran</i> <i>tran</i> <i>tran</i> <i>tran</i> <i>tran</i> <i>tran</i> <i>tran</i> <i>tran</i> <i>tran</i> <i>tran</i> <i>tran</i> <i>tran</i> <i>tran</i> <i>tran</i> <i>tran</i> <i>tran</i> <i>tran</i> <i>tran</i> <i>tran</i> <i>tran</i> <i>tran</i> <i>tran</i> <i>tran</i> <i>tran</i> <i>tran</i> <i>tran</i> <i>tran</i> <i>tran</i> <i>tran</i> <i>tran</i> <i>tran</i> <i>tran</i> <i>tran</i> <i>tran</i> <i>tran</i> <i>tran</i> <i>tran</i> <i>tran</i> <i>tran</i> <i>tran</i> <i>tran</i> <i>tran</i> <i>tran</i> <i>tran</i> <i>tran</i> <i>tran</i> <i>tran</i> <i>tran</i> <i>tran</i> <i>tran</i> <i>tran</i> <i>tran</i> <i>tran</i> <i>tran</i> <i>tran</i> <i>tran</i> <i>tran</i> <i>tran</i> <i>tran</i> <i>tran</i> <i>tran</i> <i>tran</i> <i>tran</i> <i>tran</i> <i>tran</i> <i>tran</i> <i>tran</i> <i>tran</i> <i>tran</i> <i>tran</i> <i>tran</i> <i>tran</i> <i>tran</i> <i>tran</i> <i>tran</i> <i>tran</i> <i>tran</i> <i>tran</i> <i>tran</i> <i>tran</i> <i>tran</i> <i>tran</i> <i>tran</i> <i>tran</i> <i>tran</i> <i>tran</i> <i>tran</i> <i>tran</i> <i>tran</i> <i>tran</i> <i>tran</i> <i>tran</i> <i>tran</i> <i>tran</i> <i>tran</i> <i>tran</i> <i>tran</i> <i>tran</i> <i>tran</i> <i>tran</i> <i>tran</i> <i>tran</i> <i>tran</i> <i>tran</i>	n the site f the phot heet need te: me/slot # me/slot # <i>log sheet</i> site inven <b>HE FOL</b> of drawin tion along ts along v <b>Below</b>	for list o for list o ory file. LOWIN ated year g a typic g one sid <i>i</i> th the b <b>This Lin</b> <i>i</i> Ye	ken as part of ncluded with th Date Date Date f photo roll or s <b>G AS WELL</b> built, and contrit al middle bent e. arn's exterior of the S NO	a survey for which ne negatives/slid Taken Taken Slide entries. Suting or noncontri- of the barn.	les and the following
Comme	nts:							
Evaluate	ed by (name/title):						Date:	

Page 1

Boettcher, Julius and Emilie, House	Bremer
Name of Property	County
419 1 <sup>st</sup> St SE	Waverly
Address	City

#### 7. Description

This 2-story two-family house is estimated to have been built in 1888 according to Bremer County Assessor records. Property Transfer Records show that Julius Boettcher acquired the property in 1872 and held it with his wife, Emilie, until after his death in 1889. The property passed through several attorneys, a banker and a real estate agent before Carl Grawe acquired it in 1910. He and his wife Mary resided here in 1913 according to city directory listings. The 1888 date suggested for the house's construction is consistent with its design and the settlement pattern of this section of the neighborhood.

This frame house is an example of a vernacular 2-story Gable-Front-and-Wing house form. Originally built as a single family house, it has a moderate-pitched intersecting-gable roof with a low-pitched hipped-roof porch tucked in the right-hand ell. The house has a stone foundation with a parged finish and wide clapboard-style aluminum siding on the walls. The porch projects slightly forward of the front façade and is enclosed with matching siding, a pair of separate entrances, and several 1/1 windows above the closed balustrade. The skirting panels have been replaced by concrete infill and a set of wide concrete steps.

Fenestration includes widely spaced double-hung windows on the sides and paired windows on the front-gable façade. The house has a detached1-story double-bay garage with a broad, low-pitched roof. According to Bremer County Assessor records, the garage was erected in 1978.

Alterations: porch enclosure (undated); duplex conversion (undated) and aluminum siding (undated).

#### 8. Significance

The Boettcher House at 419 1<sup>st</sup> Street SE is an example of a vernacular 2-story Gable-Front-and-Wing house form. The house was part of the main wave of homebuilding in the neighborhood that extended from the 1880s through the post-World War I years. The house qualifies for the National Register of Historic Places as contributing resource to the historic district under Criterion C and the garage is considered noncontributing.

Property Transfer Records show that Julius Boettcher acquired the property in 1872 and held it with his wife, Emilie, until after his death in 1889. As a widow, Emilie transferred the property to Edward A, Dawson, an attorney in 1893. Dawson in turn sold the house to A.M. Potter, another attorney, in 1896. In 1899, Albert M. Potter sold the house to Richard Cullinane, a real estate agent, who in turn passed it to G.A. Grossman, a banker. In 1910 Grossman sold the property to Carl Grawe. He and his wife Mary resided here in 1913 according to city directory listings. Carl worked as a printer for the Bremer County Independent newspaper and his father Joseph F. Grawe was the editor and author of the *History of Bremer County, Iowa, Volumes I and II* that was published in 1914.

#### 9. Sources

Atlas of Bremer County, Iowa. Waverly, Iowa: Waverly Publishing Company, 1917.

Page 2

Boettcher, Julius and Emilie, House	Bremer
Name of Property	County
419 1 <sup>st</sup> St SE	Waverly
Address	City

Atlases of Bremer County. microfilm copies of atlases for 1875, 1894 and 1927, Waverly Public Library.

- Bremer County History Book Committee. *Bremer County History, 1985.* Dallas, Texas: Taylor Publishing, 1985.
- Grawe, Joseph F. *History of Bremer County, Iowa, Volumes I and II.* Chicago: S.J. Clarke Company, 1914.
- History of Butler and Bremer Counties, Iowa. Springfield, Illinois: Union Publishing, 1883.
- Sanborn Company Maps. New York: Sanborn Map Company, 1885, 1892, 1897, 1905, 1915, 1927, and 1927 updated to 1943.
- Vertical file collection, Waverly Public Library.
- Waverly building histories, miscellaneous bound volumes in reference collection, Waverly Public Library.

Waverly city directories, 1899 and 1913.

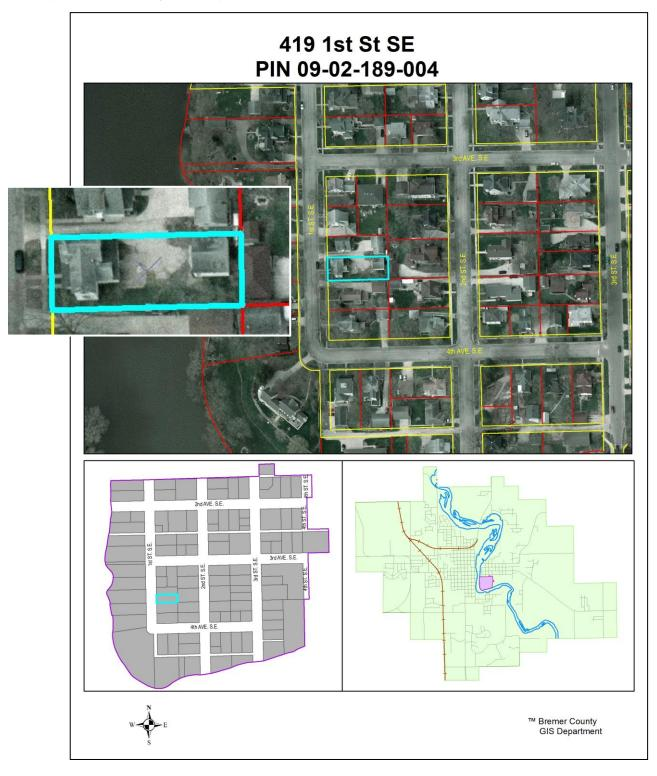
Waverly Heritage Days historical walking tour brochures for 1995, 1996, 1997, 1998, 1999 and 2000.

Waverly Historic Photo Collection, Waverly Public Library.

Page 3

Boettcher, Julius and Emilie, House	Bremer
Name of Property	County
419 1 <sup>st</sup> St SE	Waverly
Address	City

Site Map: Bremer County GIS Department, 12/2011.



Page 4

Boettcher, Julius and Emilie, House	Bremer
Name of Property	County
419 1 <sup>st</sup> St SE	Waverly
Address	City



Photographs: 419 1<sup>st</sup> St. SE, looking southeast and northeast; detail of apartment entrance doors, looking northeast, Marlys Svendsen, photographer, 11/3/2011.





Page 5

Boettcher, Julius and Emilie, House	Bremer
Name of Property	County
419 1 <sup>st</sup> St SE	Waverly
Address	City



Photographs: looking east, northeast, and southeast, Justine Zimmer, IHSEMD, photographer, 4/23/2009.





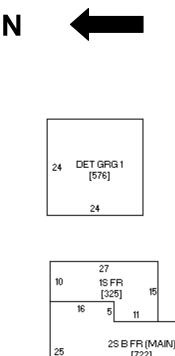
Page 6

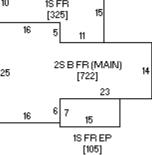
Boettcher, Julius and Emilie, House	Bremer
Name of Property	County
419 1 <sup>st</sup> St SE	Waverly
Address	City

#### Additional Information:

Floor plan, 419 1<sup>st</sup> St. SE, Bremer County Assessor website; available at

http://beacon.schneidercorp.com/PhotoEngine/Sketch.aspx?appid=330&keyvalue=0902189004&index =0&size=0; accessed 1/15/2012.





Sketch by www.camavision.com