Site Inventory Form State Historical Society of Iowa (November 2005)	Relations	trict with kn hip: □ Co to a potenti er Status:(a eview & Co	own ntribu al dis any th ompli	boundaries (enter uting Doncon strict with yet unkn nat apply) Liste ance (R&C) Numl	atributing own bounda d	o.) <u>09-00962</u>
1. Name of Property						
historic name Curtis, Sidney H.and	<u>l Sarah, House (</u>	west half)				_
other names/site number						
2. Location						
street & number 88 2 nd Ave St SE						
city or town <u>Waverly</u> Legal Description: (If Rural) Townsh	vin Namo	Town		vicinity, cour		Quarter of Quarter
		TOWI	<u> </u>			
(If Urban) Subdivision Original			Block	<(s) <u>FR 5</u>	Lot(s) Lot	t 1 except E 86'8"
3. State/Federal Agency Certifica 4. National Park Service Certifica	<u> </u>	-				
5. Classification		Section				
Category of Property (Check only on	e box) Number (of Resourc	es w	vithin Property		
⊠ building(s)	If Non-Eli	gible Prope				r number of:
district	Enter nun			Contributing	g Noncon	tributing
☐ site ☐ structure	—	buildings sites		<u>1</u>	—	buildings sites
	—	structures				structures
		objects				objects
		Total		<u>1</u>	_	Total
Name of related project report or mu Title Waverly's NW & SE Neighborhoods				Hist		roperty examination). Iral Data Base Number
6. Function or Use						
Historic Functions (Enter categories t	rom instructions)		Curr	ent Functions (Er	nter categories f	rom instructions)
01A Single Dwelling			01A 3	Single Dwelling		
01C05 Garage			01C05 Garage			
				_		
7. Description						
Architectural Classification (Enter	categories from inst	ructions)	Mate	erials (Enter categorie	es from instructi	ons)
<u>05D Queen Anne</u>			found	dation	<u>16 Clay Tile</u>	2
		· · · · · · · · · · · · · · · · · · ·	walls	(visible material)	<u>15B Vinyl</u>	
			roof		08A Asphal	t/Shingle
			other			
Narrative Description (X SEE		SHEETS,	WH	ICH MUST BE CC	MPLETED)	
8. Statement of Significance Applicable National Register Criteria	Mark "v" rannas		on of		rolovant Nation	al Dogistor oritoria)
Yes No More Research Re				is associated with s		
\square Yes \square No \square More Research Re				is associated with the	-	
🛛 Yes 🗌 No 🗌 More Research Re	ecommended	C Pro	perty	has distinctive arch	itectural chara	cteristics.
□ Yes 🛛 No 🗆 More Research Re	ecommended	D Pro	perty	yields significant inf	ormation in ar	chaeology or history.

County City	<u>Bremer</u> Waverly	Address 88 2 nd Ave S	<u>St SE</u>					Number <u>09-00858</u> Number <u>09-00962</u>
□ A ⊠ B □ C	Considerations Owned by a religious for religious purpose Removed from its or A birthplace or grave A cemetery	s. iginal location.	🗌 F	A comm	emorative In 50 yea	e property.	t, or structure. chieved signific	ance within the past
Areas o	of Significance (Ent	ter categories from instructi	ions)		ificant l			
<u>02 ARC</u>	<u>HITECTURE</u>			<u>189</u> <i>Othe</i>	dates, inc	Check if cire		d date half moved in ca. 1920
	a nt Person e if National Register Cr	iterion B is marked above)		Arch		uilder		
		Corey,	George	Build e (masor		n, Charles ar	nd Fahnstock	, Gus (carpenters)
	ve Statement of or Bibliographical	Significance (X Si	EE COI	NTINUA	TION SH	HEETS, WHI	CH MUST BE	COMPLETED)
		ation sheet for citations of th	a books	articlos	and other s		proparing this for	
-	graphic Data		IE DOOKS	, articles, a		Sources used in		
	erences (OPTIONAL)							
Zone	Easting	Northing			Zone	Easting		Northing
1				2				
3				4				
		neet for additional UTM refe	rences o	r commen	te			
11 For	m Prepared By			Commen	15			
		en, Svendsen Tyler, In						
		averly, Historic Preser		Commis	sion		date	e 9/2012
	number N3834 De		valion	Commis	51011			e <u>715/469-3300</u>
	own <u>Sarona</u>				s	tate WI	zip code	
		TATION (Submit the foll	lowing if	oms with	-		2.10 0000	
	L PROPERTIES		lowing it	cilis with	the comp			
		ty's location in a town/ci	tv or tov	vnshin				
 Site Pho cura 	<i>plan:</i> showing positi <i>tographs:</i> represent tor of the negatives of ds to be provided below Roll/ Roll/	on of buildings and struct tative black and white ph or color slides, a photo/ca ow on this particular inver- slide sheet # slide sheet # slide sheet #	ctures of notos. If atalog s entory si Fra Fra	n the site f the phot heet nee	os are tal ds to be ir	ken as part of ncluded with tl Date Date	a survey for wh	
	See continuation shee	et or attached photo & sl thout negatives are also	lide cata	log shee	for list of			-
FOR CE	ERTAIN KINDS OF	PROPERTIES, INCL	UDE T	HE FOL	LÓWIN			
		ist of structures and buildin	ngs, know	n or estim	ated year	built, and contril	buting or noncon	tributing status)
b.	A sketch of the frame A photograph of the	e/truss configuration in the loft showing the frame c	onfigura	ition alon	g one side	e.		
		f the interior space arrar					aimensions in f	eet.
Concur	with above survey	on Office (SHPO) Use opinion on National R nated property or part	Register	eligibilit	y: 🗌 Ye	s 🗌 No 🗌	More Resea	rch Recommended
Comme	nts:							
Evaluate	ed by (name/title):						Date:	

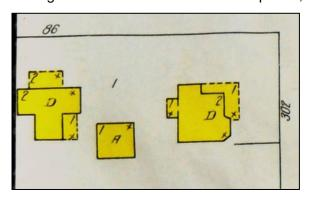
Bremer	
County	
Waverly	
City	
	County Waverly

7. Description

Page 1

This 2-story single-family house is estimated to have been built in 1895 according to Bremer County Assessor records. The building originally comprised the west half of a larger house that was divided at an unknown time with the east half remaining at 302 1st Street SE. Property transfer records show the entire property that eventually contained both halves of the original house acquired by S.H. Curtis prior to ca. 1865 when he purchased Lots 1 and 2 in Fractional Block 5 of the Original Town. Newspaper accounts from April 1891 through January 1892 describe the house under construction on Water Street (1st Street) including one notice on January 21, 1892 describing the house as "finished." The April 23,

1891 *Waverly Republican* article notes that "Mr. Curtis new residence will be built from plans furnished by modern architects and will be spacious, comfortable and pretty." The Curtis family grew to have 10 children so it is not clear whether or not the full house was finished in 1892 or had later additions. The historic photos from 1896 and 1906 at the end of this form suggest that the east half was built separately with the west half constructed in one or more phases as the family grew. Ownership of Lots 1 and 2 were separated in 1919 and 1920 suggesting that the larger Curtis House remained as one piece at that time. The



entire Lot 1 was transferred to Minnie Anhalt, wife of J. Louis Anahlt, in 1919. By the time the 1927 Sanborn Map (right) was published, the two halves of the original house were separate residences. This information suggests that the west half was moved sometime between ca. 1916 when Sarah Curtis began settling her husband's estate and 1927. The 1913 city directory does not show a separate address for the west half. Together, this information suggests a move date of ca. 1920 for the west half, which had been originally built in either 1892 as part of the larger Curtis House or as an addition made after the 1906 photo showing the east half of the house as the Curtis residence.

The west half of the Curtis House (west half) is an example of a 2-story Queen Anne Style house with a Cross-Gabled roof form. The moderate pitched roof as pent-gabled wings with narrow eaves along the slopes. Because the house originally comprised the west wing of the house, it does not have a main entrance as might be expected. The 2-story north wing has a sleeping porch on the upper level and the lower level was unenclosed on the 1927 Sanborn Map suggesting that the main entrance was on the north side of the wing. This area is enclosed in 2012. The house has a dark brown colored clay tile block for the foundation with narrow-width clapboard-style vinyl siding for the first and second levels and replacement wood shingles for the flared belt course between the first and second levels. A section of the original square-cut wood shingles appeared in the east gable peak in a 2009 photo.

The current 2-story porch has been enclosed on the lower level with the main entrance facing east. Tile block are used for the foundation and matching vinyl siding for the walls. The upper level of the porch has a sleeping porch configuration with rows of 1/1 double-hung windows on the three facades and vinyl siding on the walls.

Page 2

Curtis, Sidney H.and Sarah, House (west half)	Bremer	
Name of Property	County	
88 2 nd Ave St SE	Waverly	
Address	City	

Fenestration includes 2/2 and 1/1 double-hung windows of various sizes. The east façade has narrow sash and the south façade has larger windows with a 2/2 window on the lower level next to the entrance. Short 1/1 sash are in the enclosed first floor of the 2-story porch.

The house according to oral history accounts was originally connected to a larger house for the Curtis' extended family. The house halves were likely separated sometime after S.H. Curtis' death in 1914 and before the 1927 Sanborn Map depicts them as separate buildings. The modern front-gable roof garage was built in 1979 according to Assessor records.

Alterations: house moving (ca. 1920); porch enclosure (post-1927); siding and modern shingles on belt course (undated); garage (1979).

8. Significance

The Curtis House (west half) is an example of a 1890s era Queen Anne Style house form that was originally part of a larger house that was separated and moved in ca. 1920. The house's original construction was part of the main wave of homebuilding in the neighborhood that extended from the 1880s through World War I Its move was part of the continuing infilling of vacant lots that increased the density of the neighborhood through the early 1950s. The house qualifies for the National Register of Historic Places as a contributing resource in the historic district under Criterion C. Its move is more than 50 years old making it part of the historic development of the house.

Sidney H. Curtis immigrated to Iowa from Erie County, Pennsylvania in 1855. He opened the first hardware store in Bremer County the same year. He became a civic leader and eventually was associated with the Republican Party. He held the position as a Bremer County Supervisor and was chairman of the Board of Supervisors in 1873. His sons joined him in the hardware business and continued it after his death in 1914. A brief biography taken from *The American Artisan and Hardware Record* in 1915 appears below:

Sidney H. Curtis of Waverly was a pioneer merchant of Northern Iowa, having operated a hardware store on the same site for fifty-nine years, passed away on October 25th.

He had been a member of our association since 1903. Sidney H. Curtis was born in Oneida County, New York, Oct. 19th, 1829; was apprenticed as a tinner at the age of fifteen in Erie County, Pennsylvania. He moved to Waverly in 1855 and opened the first hardware store in Bremer County and the business is still being operated on the same site by his sons.

A pioneer in business and in the civic upbuilding of his town and county, his name is prominently identified with all that goes to the upbuilding of the state. His activities were given to his business in preference to political preferment, although he was closely connected with the social centers of his community in church and Masonic work, being a charter member of his lodge and for fifty years a trustee of the Methodist Church.

In every way Mr. Curtis stood for what is best in the life of the town and county of which he was so eminent a representative.

Page 3

Bremer	
County	
Waverly	
City	
	County Waverly

9. Sources

Atlas of Bremer County, Iowa. Waverly, Iowa: Waverly Publishing Company, 1917.

Atlases of Bremer County. microfilm copies of atlases for 1875, 1894 and 1927, Waverly Public Library.

- Bremer County History Book Committee. *Bremer County History, 1985.* Dallas, Texas: Taylor Publishing, 1985.
- Curtis, Sidney H., obituary. *The American Artisan and Hardware Record*, Volume 69, Number 8. February 20, 1915.
- Grawe, Joseph F. *History of Bremer County, Iowa, Volumes I and II.* Chicago: S.J. Clarke Company, 1914.
- Gue, Benjamin F. *History of Iowa: From the Earliest Times to the Beginning of the Twentieth Century. Volume 4,* Century History, Co., 1903, *p.* 225.

History of Butler and Bremer Counties, Iowa. Springfield, Illinois: Union Publishing, 1883.

- Sanborn Company Maps. New York: Sanborn Map Company, 1885, 1892, 1897, 1905, 1915, 1927, and 1927 updated to 1943.
- Waverly building histories, miscellaneous bound volumes in reference collection, Waverly Public Library.
- Waverly city directories, 1899 and 1913.
- Waverly Public Library Historic Photograph Collection, bound volumes in reference collection, Waverly Public Library.
- Waverly Heritage Days historical walking tour brochures for 1995, 1996, 1997, 1998, 1999 and 2000. Vertical file collection, Waverly Public Library.

Waverly newspaper articles: *Waverly Republican* - 4/16/1891, 4/23/1891, 5/21/1891, 7/9/1891, 9/24/1891, 10/22/1891, 12/31/1891, 1/21/1892 and 10/31/1895.

Page 4

Curtis, Sidney H.and Sarah, House (west half)	Bremer
Name of Property	County
88 2 nd Ave St SE	Waverly
Address	City

Site Map: Bremer County GIS Department, 12/2011.



Page 5

Curtis, Sidney H.and Sarah, House (west half)	Bremer	
Name of Property	County	
88 2 nd Ave St SE	Waverly	
Address	City	

Photographs: 88 2nd Ave. SE, looking southwest, Marlys Svendsen, photographer, 11/3/2011.



Page 6

Curtis, Sidney H.and Sarah, House (west half)	Bremer	
Name of Property	County	
88 2 nd Ave St SE	Waverly	
Address	City	

Photographs: 302 1st St. SE and in background, 88 2nd Ave SE, winter streetscape, looking west (top); 88 2nd Ave SE, looking southwest (below), Justine Zimmer, IHSEMD, photographer, 1/24/2009.



Continuation Sheet

Page 7

Curtis, Sidney H.and Sarah, House (west half)	Bremer
Name of Property	County
88 2 nd Ave St SE	Waverly
Address	City

Photographs: 88 2nd Ave. SE, looking southwest, Justine Zimmer, IHSEMD, 4/23/2009.




Page 8

Curtis, Sidney H.and Sarah, House (west half)	Bremer
Name of Property	County
88 2 nd Ave St SE	Waverly
Address	City

Historic Photographs: East half of original Curtis House at 302 1st St. SE, looking southwest, early winter 1906; from *Semi Centennial Souvenir of Waverly*, 1896 (Waverly Public Library Historic Photograph Collection); west half does not appear on either photo.



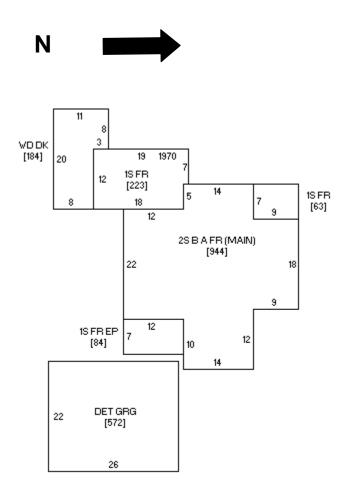


Page 9

Bremer
County
Waverly
City

Additional Information:

Floor plan, 88 2nd Ave. SE, http://beacon.schneidercorp.com/Application.aspx?AppID=330&LayerID= 3621&PageTypeID=4&PageID=2342&Q=1142534293&KeyValue=0902184001; accessed 1/19/2012.



Sketch by www.camavision.com