State Historical Society of Iowa (November 2005)	State Inventory No. 09-  Part of a district with Relationship:  Contributes to a pote National Register Status 9-Digit SHPO Review & Non-Extant (enter years)	known bound Contributing ntial district v ::(any that ap Compliance	daries (enter in Noncontroll with yet unknouply)  Listed	ributing wn boundaries De-listed NHL	DOE
1. Name of Property					
historic name Schlaberg, Warren	and Ann, House				
other names/site number					
2. Location					
street & number 422 2 <sup>nd</sup> St SE city or town Waverly Legal Description: (If Rural) Towns	hip Name To		cinity, county Range No.	y <u>Bremer</u> Section Quarter of Qu	uarter
(If Urban) Subdivision Jacob		Block(s)	Lo	ot(s) North half Lots 3 &	4
3. State/Federal Agency Certific					
<ul><li>4. National Park Service Certific</li><li>5. Classification</li></ul>	ation [Skip this Section				
Category of Property (Check only o	no how) Number of Pesou	ırcas within	Property		
building(s)     district     site     structure     object	If Non-Eligible Pro Enter number of:  building: sites structure objects Total	pperty s		pperty, enter number of:  Noncontributing  1 buildings  sites  structures  objects 1 Total	_
Name of related project report or me Title Waverly's NW & SE Neighborhood				rical Architectural Data Base Num	
6. Function or Use Historic Functions (Enter categories	from instructions)	Current F	unctions (Ent	er categories from instructions)	
01A Single Dwelling	nom instructions)	01A Single		er categories from matructions)	
01C05 Garage		01C05 Ga	<del>-</del>		
7. Description					
Architectural Classification (Ente	r categories from instructions)	Materials	(Enter categories	from instructions)	
07E Bungalow/Craftsman		foundation	. <u>1</u>	10A Concrete Block	
		walls (visit	ole material) 1	15B Vinyl; 02B Wood Shing	<u>gles</u>
		roof	<u>C</u>	08A Asphalt/Shingle	
		other	_		
Narrative Description (⊠ SEE	CONTINUATION SHEET	S, WHICH M	IUST BE COM	MPLETED)	
8. Statement of Significance					
Applicable National Register Criteri  ☐ Yes ☐ No ☐ More Research R	ecommended A F ecommended B F ecommended C F	Property is ass Property is ass Property has d	ociated with sig ociated with the istinctive archite		

County City	Bremer Waverly	Address 422 2 <sup>nd</sup> St S	<u>E</u>					Number <u>09-00880</u> Number <u>09-00962</u>
□ A □ B □ C	Owned by a religious for religious purpose Removed from its or A birthplace or grave A cemetery	es. riginal location.	□F	A comm	emorativ n 50 yea	e property.	ect, or structure.	cance within the past
Areas	of Significance (En	ter categories from instruction	ons)		ificant			
02 ARC	CHITECTURE			<u>1910</u>			irca or estimated	d date
	cant Person e if National Register Ci	riterion B is marked above)		Archi Build	er		ral contractor	
Narrat	ive Statement of	F <b>Significance</b> (⊠ SE	E CO					E COMPLETED)
	or Bibliographical	· · · · · · · · · · · · · · · · · · ·						,
		ation sheet for citations of the	e books	, articles, a	nd other s	ources used in	n preparing this fo	rm
	ographic Data							
UTM Ref	erences (OPTIONAL) Easting	Northing			Zone	Easting		Northing
1	Easing	Noruning		2	Zone	Lasung		Northing
3				4	_			
	Can continuation of	and for additional LITM refer			ta.			
11 For	m Prepared By	neet for additional UTM refer	ences c	or commen	ıs			
		en, Svendsen Tyler, Ind	<u> </u>					
		averly, Historic Preserv		Commis	sion		date	e <u>9/2012</u>
	k number <u>N3834 D</u>							e 715/469-3300
city or t	own <u>Sarona</u>				S	tate <u>WI</u>	zip code	e <u>54870</u>
		TATION (Submit the follo	owing i	tems with	the comp	leted form)		
_	LL PROPERTIES							
2. Site 3. Pho cura nee	e plan: showing posite totographs: representator of the negatives of the state of the provided belong the provided by the provided	rty's location in a town/cit ion of buildings and struc itative black and white ph or color slides, a photo/ca low on this particular inve /slide sheet # /slide sheet # et or attached photo & sli ithout negatives are also	tures o otos. I atalog s ntory s Fra Fra Fra	n the site f the phot heet need ite: me/slot # me/slot # me/slot # alog sheed	os are tal	ken as part oncluded with Date Date Date	of a survey for we the negatives/s e Taken e Taken e Taken e Taken	
		F PROPERTIES, INCL				G AS WELI	L	
		ist of structures and building						ntributing status)
b.	A sketch of the fram A photograph of the	e/truss configuration in th loft showing the frame co of the interior space arran	onfigura	ation along	g one sid	e.		feet
		on Office (SHPO) Use						
Concur	with above survey	opinion on National Re unated property or part	egister	eligibilit	/: 🗌 Ye	s 🗌 No 📋	☐ More Resea	rch Recommended
Comme	ents:							
Evalua	ted by (name/title):						Date:	

#### **Iowa Site Inventory Form Continuation Sheet**

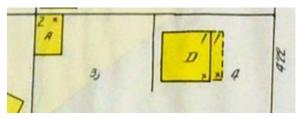
Page 1

Schlaberg, Warren and Ann, House	Bremer
Name of Property	County
422 2 <sup>nd</sup> St SE	Waverly
Address	City

#### 7. Description

This 2-story single-family house is estimated to have been built in 1935 according to Bremer County Assessor records. However, the 1927 Sanborn Map shows the building already in place. This is the first map depicting this portion of the neighborhood. Newspaper accounts from 1910 describe construction progress. Therefore, the more likely construction date is ca. 1910.

This frame house is an example of a Bungalow Style house based on the 2-Story Side-Gabled Roof form. It features a mix of Classical and Craftsman Style ornamentation. The 1927 Sanborn Map (right) incorrectly identifies the house as 1-story. It has a broad moderate-pitched side-gable roof with a porch



recessed across the full front façade. The house has a rock-faced concrete block foundation with a mix of original and replacement finishes on the walls. The first floor has narrow-width clapboard-style vinyl siding on the walls and a contrasting color for the corner boards and window trim. The original finishes are retained in the side gable ends. They include nine wide bands of alternating square-cut, saw-tooth, and fish-scale shingles, painted in contrasting colors in 2012.

The front façade features a large gabled dormer with a recessed balcony surrounded by shingle clad flared walls and a short balustrade composed of square spindles across the front. The dormer has a closed gabled peak also clad in bands of fish-scale shingles with a small keystoned oval window centered in the gable. The recessed rear wall of the dormer/balcony has an entrance door centered between 4/1 double-hung windows with vertical lights in the upper sashes.

The recessed porch is symmetrically arranged with rock-faced concrete block pedestals at the outer corners and flanking the wide front steps at the center. Half-height smooth-finished wood columns rest on the evenly spaced pedestals and support the wide, paneled porch roof cornice. The front balustrades have closely spaced square spindles and the north and south ends of the porch have closed balustrades that extend to ground level finished in narrow vinyl siding. The front panels below the open balustrades have semi-circular openings filled with vertical lattice and vinyl clapboard siding in the surrounding areas.

Fenestration includes single and paired 1/1 double-hung windows generally narrow and tall on the first and second floors. The windows appear to be replacements since no multi-light vertical upper sash are found except those on the balcony wall. One of several exceptions, is the feature window group on the front façade, lower level to the left of the entrance. This group includes a cottage window in the center flanked by narrow 1/1 double-hung units. The cottage window's horizontal upper sash has a leaded light pattern featuring a art glass crest and geometric surrounding lights. Other exceptions are the keystone oval windows in the peaks of the gabled north and south facades. Another feature window group is the angled bay window on the north façade with short 1/1 double-hung units likely surrounding a window seat.

The 1927 Sanborn (above) shows the house with a 2-story garage, which is likely the one identified by Assessor's records as having been built in 1945. It has a broad front gable roof with separate overhead

Site Number <u>09-00880</u>
Related District Number 09-00962

#### **Iowa Site Inventory Form Continuation Sheet**

Page 2

Schlaberg, Warren and Ann, House	Bremer
Name of Property	County
422 2 <sup>nd</sup> St SE	Waverly
Address	City

doors on the right and a passage door and storage area on the left. A door/window is located beneath the peak.

Alterations: siding (undated).

#### 8. Significance

The Schlaberg House at 422 2<sup>nd</sup> Street SE is an example of Bungalow Style house based on the 2-Story Side-Gabled Roof form that features a mix of Classical and Craftsman Style ornamentation. The house was part of the main wave of homebuilding in the neighborhood that extended from the 1880s through the post-World War I years. The house qualifies individually for the National Register of Historic Places and the garage as a contributing resource to the historic district under Criterion C.

In April 1910, Warren C. Schlaberg purchased this parcel in the Hess Addition from F.E. Eldredge according to Bremer County Proprety Transfer Records. On June 2, 1910, the *Bremer County Independent* announced that the Schlaberg's new residence in the Fourth Ward would be under construction soon. George Blain would complete the foundation work and W.H. Woodring would have the contract for the house. The article predicted that "when completed (the house) will be one of the finest homes in Waverly."

This address is listed in the 1913 city directory as occupied by "Warren and Anne Slaberg [sic]" with no occupation listed for Warren. The family was not listed in the 1899 directory making it possible that the couple was retiring to Waverly when they built their house in 1910. The couple continued to reside here until the deaths – for Ann in 1943 and Warren in 1945. Both were buried at Harlington Cemetery.

#### 9. Sources

Atlas of Bremer County, Iowa. Waverly, Iowa: Waverly Publishing Company, 1917.

Atlases of Bremer County. microfilm copies of atlases for 1875, 1894 and 1927, Waverly Public Library.

Bremer County History Book Committee. *Bremer County History, 1985.* Dallas, Texas: Taylor Publishing, 1985.

Grawe, Joseph F. *History of Bremer County, Iowa, Volumes I and II.* Chicago: S.J. Clarke Company, 1914.

History of Butler and Bremer Counties, Iowa. Springfield, Illinois: Union Publishing, 1883.

Sanborn Company Maps. New York: Sanborn Map Company, 1885, 1892, 1897, 1905, 1915, 1927, and 1927 updated to 1943.

Vertical file collection, Waverly Public Library.

# **Iowa Site Inventory Form Continuation Sheet**

Page 3

Schlaberg, Warren and Ann, House	Bremer
Name of Property	County
422 2 <sup>nd</sup> St SE	Waverly
Address	City

Waverly building histories, miscellaneous bound volumes in reference collection, Waverly Public Library.

Waverly city directories, 1899 and 1913.

Waverly Heritage Days historical walking tour brochures for 1995, 1996, 1997, 1998, 1999 and 2000.

Waverly Historic Photo Collection, Waverly Public Library.

Waverly newspaper articles: Bremer County Independent, 6/2/1910 and 9/1/1910.

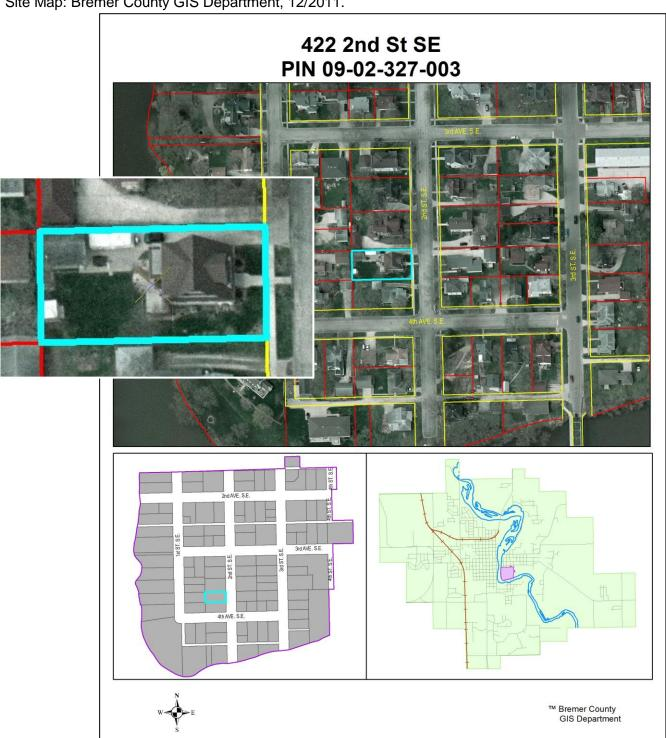
#### Site Number <u>09-00880</u> Related District Number 09-00962

#### **Iowa Site Inventory Form Continuation Sheet**

Page 4

Schlaberg, Warren and Ann, House	Bremer
Name of Property	County
422 2 <sup>nd</sup> St SE	Waverly
Address	City

Site Map: Bremer County GIS Department, 12/2011.



## **Iowa Site Inventory Form Continuation Sheet**

Page 5

Schlaberg, Warren and Ann, House	Bremer
Name of Property	County
422 2 <sup>nd</sup> St SE	Waverly
Address	City

Photographs: 422 2nd St. SE, looking southwest and garage, looking west, Marlys Svendsen, photographer, 11/3/2011.





# **Iowa Site Inventory Form Continuation Sheet**

Page 6

Schlaberg, Warren and Ann, House	Bremer
Name of Property	County
422 2 <sup>nd</sup> St SE	Waverly
Address	City

Photographs: 422 2nd St. SE, porch, looking northwest and skirting detail, looking west, Marlys Svendsen, photographer, 11/3/2011.






## **Iowa Site Inventory Form Continuation Sheet**

Page 7

Schlaberg, Warren and Ann, House	Bremer
Name of Property	County
422 2 <sup>nd</sup> St SE	Waverly
Address	City

Photographs: 422 2nd St. SE, cottage window group, looking west and dormer/balcony, looking west, Marlys Svendsen, photographer, 11/3/2011.





# **Iowa Site Inventory Form Continuation Sheet**

Page 8

Schlaberg, Warren and Ann, House	Bremer
Name of Property	County
422 2 <sup>nd</sup> St SE	Waverly
Address	City

Photographs: 422, 2<sup>nd</sup> St. SE, looking west and northwest, Justine Zimmer, IHSEMD, photographer, 4/23/2009.





## **Iowa Site Inventory Form Continuation Sheet**

Page 9

Schlaberg, Warren and Ann, House	Bremer
Name of Property	County
422 2 <sup>nd</sup> St SE	Waverly
Address	City

Photographs: 422, 2<sup>nd</sup> St. SE, looking west and northwest, Justine Zimmer, IHSEMD, photographer, 4/23/2009.





## **Iowa Site Inventory Form Continuation Sheet**

Page 10

Schlaberg, Warren and Ann, House	Bremer
Name of Property	County
422 2 <sup>nd</sup> St SE	Waverly
Address	City

Photographs: 422, 2<sup>nd</sup> St. SE, streetscape, looking northwest, and winter scene, looking southwest, Justine Zimmer, IHSEMD, photographer, 4/23/2009 and 1/24/2012.





#### **Iowa Site Inventory Form Continuation Sheet**

Page 11

Schlaberg, Warren and Ann, House	Bremer
Name of Property	County
422 2 <sup>nd</sup> St SE	Waverly
Address	City

#### **Additional Information:**

Floor plan, 422 2nd St. SE, Bremer County Assessor website; available at http://beacon.schneidercorp.com/PhotoEngine/Sketch.aspx?appid=330&keyvalue=0902327003&index =0&size=0; accessed 2/19/2012.



