Site Inventory Form State Historical Society of Iowa (November 2005)	Relationship: C	known boundaries Contributing	et unknown boundaries Listed De-listed NHL DOE
1. Name of Property			
historic name Chapman, W.S. and	d Louisa, House		
other names/site number			
2. Location			
street & number 502 2 nd St SE city or town Waverly Legal Description: (If Rural) Towns (If Urban) Subdivision Jacob	Hess Addition		county <u>Bremer</u> ange No. Section Quarter of Quarter Lot(s) N 1/2 Lots 11 & 12
3. State/Federal Agency Certific			
4. National Park Service Certific	ation [Skip this Section]		
5. Classification	ne box) Number of Resou	race within Dren	- make -
Category of Property (Check only o	If Non-Eligible Properties of the source of	perty If Eli Cont s <u>1</u>	gible Property, enter number of: ributing Noncontributing 1 buildings _ sites _ structures _ objects
Waverly's NW & SE Neighborhood 6. Function or Use	ds Historical & Architectura		s not part of a multiple property examination). Historical Architectural Data Base Number 09-028
Historic Functions (Enter categories	from instructions)	Current Function	ons (Enter categories from instructions)
01A Single Dwelling		01A Single Dwe	elling
01C05 Garage		01C05 Garage	
7. Description			
Architectural Classification (Ente	r categories from instructions)	Materials (Enter	categories from instructions)
09A03 Side-Gabled, 1-story		foundation	10A Concrete Block
		walls (visible ma	aterial) <u>05E Steel</u>
		roof	08A Asphalt/Shingle
Narrative Description (⊠ SEE		other	RE COMDI ETED)
	CONTINUATION SHEET	3, WHICH MUST	BE COMPLETED)
8. Statement of Significance Applicable National Register Criteri Yes □ No □ More Research R Yes □ No □ More Research R Yes □ No □ More Research R Yes □ No □ More Research R	Recommended A P Recommended B P Recommended C P	Property is associate Property is associate Property has distincti	applying relevant National Register criteria) d with significant events. d with the lives of significant persons. ve architectural characteristics. icant information in archaeology or history.

County City	Bremer Waverly	Address 502 2 nd St S	<u>E</u>				Og-00884 Og-00962
□ A □ B □ C	Owned by a religiou for religious purpose Removed from its of A birthplace or grave A cemetery	es. riginal location.	□ F	A commemo	rative propert	object, or struct y. or achieved siç	ure. gnificance within the past
Areas	of Significance (Er	nter categories from instruction	ons)		ant Dates		
02 ARC	CHITECTURE			Construct 1898 Other dat garage	⊠ check es, including rer	if circa or estin	nated date
	cant Person e if National Register C	riterion B is marked above)		Archite Architect	ct/Builder		
				Builder			
9. Maj	or Bibliographical						
	apriy ⊠ See continu ographic Data	ation sheet for citations of the	e books	s, articles, and c	ther sources us	ed in preparing tr	nis form
	erences (OPTIONAL)	Northing		2 4	ne Easting		Northing
	☐ See continuation s	heet for additional UTM refer	ences c	or comments			
	m Prepared By						
organiz street & city or t	ation <u>for City of W</u> number <u>N3834 D</u> own <u>Sarona</u>	·	ation		state <u>WI</u>	telepl zip (date <u>9/2012</u> none <u>715/469-3300</u> code <u>54870</u>
		TATION (Submit the follo	owing i	tems with the	completed forn	n)	
1. Ma ₁ 2. Site 3. Pho cura	e plan: showing posite btographs: represer ator of the negatives add to be provided be Roll. Roll. Roll. See continuation she Photos/illustrations w	or color slides, a photo/ca low on this particular inve /slide sheet # /slide sheet # et or attached photo & sli ithout negatives are also	tures o otos. I talog s ntory s Fra Fra Fra de cata in this s	n the site in ref the photos as heet needs to ite: Imme/slot # Imme/slot # Imme/slot # Imme/slot # Imme/slot # Imme/slot # Indog sheet for site inventory	re taken as pa be included v list of photo ro file.	art of a survey f with the negativ Date Taken Date Taken Date Taken oll or slide entrie	or which the Society is to be es/slides and the following
	mstead & District: (F PROPERTIES, INCL List of structures and building					oncontributing status)
b.	A photograph of the	e/truss configuration in the loft showing the frame co of the interior space arrange	nfigura	ation along or	e side.		
State F	listoric Preservati	on Office (SHPO) Use	Only	Below This	Line		
	-	opinion on National Regnated property or part	_	-		☐ More Re	esearch Recommended
Comme	ents:						
Evalua	ted by (name/title):					Date:	

Site Number 09-00884
Related District Number 09-00962

Iowa Site Inventory Form Continuation Sheet

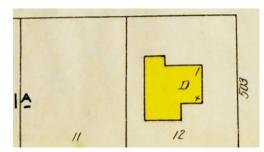
Page 1

Chapman, W.S. and Louisa, House	Bremer
Name of Property	County
502 2 nd St SE	Waverly
Address	City

7. Description

This 1-story single-family house is estimated to have been built in 1880 according to Bremer County Assessor records. Both the 1886 and 1895 lowa Census show the Chapmans residing in the 4th Ward. The 1899 and 1913 city directories list the Chapman family at this address. The 1927 Sanborn Map shows the building in place. Though the use of concrete block for the foundation suggests a later date than that estimated by the Assessor records, it is likely that the foundation was replaced at a later date. Therefore, a ca. 1880 construction date is considered accurate.

This frame house is an example of a vernacular Side-Gable Roof, 1-story house form. It has a low-pitched side-gabled roof on the main block with a low-pitched shed-gabled addition on the south façade. A broad, front-gable porch spans the front façade. It has a closed balustrade with square columns resting on the rail to either side of the steps. According to the 1927 Sanborn Map (right), both the south addition and porch were added after the 1927 map was



published. The house has a concrete foundation and beveled-style steel siding on the walls. The house has an exposed red brick chimney on the north side. Fenestration includes 1/1 double-hung windows of various sizes and horizontal sash on the south façade. A second side entrance facing north is set in a small gable-roofed projecting bay.

The house has a detached double-bay frame garage that was built in 2006 according to Assessor records. It has a broad, low-pitched side-gable roof, a single double-width overhead door, and narrow-with clapboard style vinyl siding.

Alterations: front porch addition (post-1927); south addition (post-1927); siding (undated); garage (2006).

8. Significance

The William S. and Louisa Chapman House at 502 2nd Street SE is a vernacular Side-Gable Roof, 1-story house form. The house was built during the main wave of homebuilding in the neighborhood that extended from the 1880s through the post-World War I years. The house is considered a contributing resource for this National Register historic district under Criteria A and C. The garage is considered non-contributing.

This house is an example of a modest house form sometimes built in the neighborhood to serve as a rental property or as a starter home on a lot. This case, it appears that the Chapman family resided in the house for many decades. Both the 1885 and 1895 lowa Census document the family residing in this neighborhood. In 1885 William was employed as a marshal and in 1895 he worked in a meat market. By the time th e1899 city directory was published, William was working as a policeman. When the 1913 directory was published, Louisa was a widow at this address. William died in 1908 and Louisa in 1937. Both are buried at the Harlington Cemetery.

Site Number <u>09-00884</u>
Related District Number 09-00962

Iowa Site Inventory Form Continuation Sheet

Page 2

Bremer
County
Waverly
City

9. Sources

Atlas of Bremer County, Iowa. Waverly, Iowa: Waverly Publishing Company, 1917.

Atlases of Bremer County. microfilm copies of atlases for 1875, 1894 and 1927, Waverly Public Library.

Bremer County History Book Committee. *Bremer County History, 1985.* Dallas, Texas: Taylor Publishing, 1985.

Grawe, Joseph F. *History of Bremer County, Iowa, Volumes I and II.* Chicago: S.J. Clarke Company, 1914. Available online at: http://iagenweb.org/boards/bremer/biographies/index.cgi?read=257933. Accessed 2/19/2012.

History of Butler and Bremer Counties, Iowa. Springfield, Illinois: Union Publishing, 1883.

Sanborn Company Maps. New York: Sanborn Map Company, 1885, 1892, 1897, 1905, 1915, 1927, and 1927 updated to 1943.

Vertical file collection, Waverly Public Library.

Waverly building histories, miscellaneous bound volumes in reference collection, Waverly Public Library.

Waverly city directories, 1899 and 1913.

Waverly Heritage Days historical walking tour brochures for 1995, 1996, 1997, 1998, 1999 and 2000.

Waverly Historic Photo Collection, Waverly Public Library.

Iowa Site Inventory Form Continuation Sheet

Page 3

Chapman, W.S. and Louisa, House	Bremer
Name of Property	County
502 2 nd St SE	Waverly
Address	City

Site Map: Bremer County GIS Department, 12/2011.



Site Number <u>09-00884</u>
Related District Number <u>09-00962</u>

Iowa Site Inventory Form Continuation Sheet

Page 4

Chapman, W.S. and Louisa, House	Bremer
Name of Property	County
502 2 nd St SE	Waverly
Address	City

Photographs: 502 2nd St. SE, looking south southwest and northwest Marlys Svendsen, photographer,11/3/2012.





Site Number <u>09-00884</u>
Related District Number <u>09-00962</u>

Iowa Site Inventory Form Continuation Sheet

Page 5

Chapman, W.S. and Louisa, House	Bremer
Name of Property	County
502 2 nd St SE	Waverly
Address	City

Photographs: 502 2nd St. SE, porch detail, looking west, and garage, looking southwest, Marlys Svendsen, photographer, 11/03/2011.





Site Number $\underline{09\text{-}00884}$ Related District Number $\underline{09\text{-}00962}$

Iowa Site Inventory Form Continuation Sheet

Page 6

Chapman, W.S. and Louisa, House	Bremer
Name of Property	County
502 2 nd St SE	Waverly
Address	City

Photographs: 502 2nd St. SE, looking southwest and west, Justine Zimmer, IHSEMD, photographer, 4/23/2009.





Site Number <u>09-00884</u>
Related District Number <u>09-00962</u>

Iowa Site Inventory Form Continuation Sheet

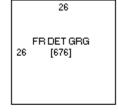
Page 7

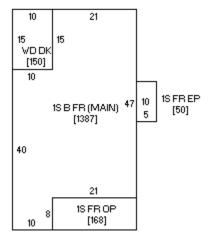
Chapman, W.S. and Louisa, House	Bremer
Name of Property	County
502 2 nd St SE	Waverly
Address	City

Additional Information:

Floor plan, 502 2nd St. SE, Bremer County Assessor website; available at http://beacon.schneidercorp.com/PhotoEngine/Sketch.aspx?appid=330&keyvalue=0902329003&index=0&size=0; accessed 2/20/2012.







Sketch by www.camavision.com