State Historical Society of Iowa (November 2005)	State Inventory No. 09  Part of a district with Relationship: Contributes to a pote National Register Status 9-Digit SHPO Review 8 Non-Extant (enter y	known bound Contributing ential district w s:(any that ap a Compliance	daries (enter in  Noncontri with yet unknov ply)  Listed	buting wn boundarie De-listed	<u>09-00962</u> s
1. Name of Property					
historic name Schlutsmeyer, Henr	y and Francis, House				
other names/site number .					
2. Location					
street & number 309 3 <sup>rd</sup> Ave SE city or town Waverly Legal Description: (If Rural) Towns  (If Urban) Subdivision Origina	·	ownship No.			uarter of Quarter  N 64' Lot 6
3. State/Federal Agency Certific					
4. National Park Service Certific	ation [Skip this Section	n]			
5. Classification					
Category of Property (Check only o  building(s)  district site structure object	Number of Reso If Non-Eligible Printer number of:  — building sites — structure objects — Total	gs res	If Eligible Projection Services Projection Services Projection Services Projection Services Project Pr	Noncontril k s s	
Name of related project report or me Title Waverly's NW & SE Neighborhood  6. Function or Use				cal Architectural	erty examination). Data Base Number
Historic Functions (Enter categories	from instructions)	Current Fi	unctions (Enter	r categories fron	instructions)
01A Single Dwelling	nom manuchons)	01A Single		categories non	i instructions)
01C05 Garage		01C05 Gai			
7. Description					
Architectural Classification (Ente	r categories from instructions)	Materials	(Enter categories	from instructions	s)
05D Late Victorian/Queen Anne		foundation	<u>0</u> .	4 Stone	
09A01 Front-Gabled Roof (two sto	<u>ries)</u>	walls (visib	le material) 0	2A Weatherb	<u>oard</u>
		roof	<u>0</u> :	8A Asphalt/S	<u>hingle</u>
		other	_		
<b>Narrative Description</b> (⊠ SEE	CONTINUATION SHEET	TS, WHICH M	UST BE COM	PLETED)	
8. Statement of Significance					
Applicable National Register Criteric  ☐ Yes ☐ No ☐ More Research R	ecommended A lecommended B lecommended C	Property is asso Property is asso Property has di	ociated with sigr ociated with the stinctive archited	nificant events lives of signific ctural characte	cant persons.

County Bremer Address 309 3 <sup>rd</sup> Ave	e SE			Site Number <u>09-00887</u> District Number <u>09-00962</u>
Criteria Considerations  ☐ A Owned by a religious institution or used for religious purposes. ☐ B Removed from its original location. ☐ C A birthplace or grave. ☐ D A cemetery	☐ F A comm	nemorative an 50 years		or structure. eved significance within the past
Areas of Significance (Enter categories from instruct  02 ARCHITECTURE	Cons 190 Othe		e Check if circa ding renovation	or estimated date
Significant Person (Complete if National Register Criterion B is marked above) ———			ilder	
Narrative Statement of Significance (⊠ S 9. Major Bibliographical References	EE CONTINUA	TION SH	EETS, WHICH	H MUST BE COMPLETED)
Bibliography ⊠ See continuation sheet for citations of t	he books, articles,	and other so	urces used in pre	eparing this form
10. Geographic Data				
UTM References (OPTIONAL)		_		
Zone Easting Northing 1	2	Zone	Easting	Northing
3 — —	4	_		
<u> </u>	•			
See continuation sheet for additional UTM refe	erences or commer	nts		
11. Form Prepared By				
name/title Marlys Svendsen, Svendsen Tyler, II				1.4.0/0040
organization for City of Waverly, Historic Prese	rvation Commis	<u>ision</u>		date <u>9/2012</u>
street & number N3834 Deep Lake Road city or town Sarona		ets	ate WI	telephone <u>715/469-3300</u> zip code <u>54870</u>
ADDITIONAL DOCUMENTATION (Submit the fo	llowing itoms with			21p code <u>5+676</u>
FOR ALL PROPERTIES	nowing items with	the comple	eteu ioiiii)	
<ol> <li>Map: showing the property's location in a town/c</li> <li>Site plan: showing position of buildings and stru</li> <li>Photographs: representative black and white p curator of the negatives or color slides, a photo/c needs to be provided below on this particular inv Roll/slide sheet # Roll/slide sheet # Roll/slide sheet # Roll/slide sheet # Photos/illustrations without negatives are also FOR CERTAIN KINDS OF PROPERTIES, INCI</li> <li>Farmstead &amp; District: (List of structures and building Barn:         <ul> <li>A sketch of the frame/truss configuration in the building photograph of the loft showing the frame of</li> </ul> </li> </ol>	ctures on the site hotos. If the pho catalog sheet nee entory site:  Frame/slot # Frame/slot # Frame/slot # Ide catalog sheet on this site inventable. THE FOI higs, known or esting the form of drawing configuration along	tos are take ds to be ind  t t for list of p tory file.  LOWING nated year b ng a typical g one side	en as part of a soluded with the  Date Ta Date Ta Date Ta Date Ta Dhoto roll or slid  AS WELL uilt, and contribut middle bent of	survey for which the Society is to be negatives/slides and the following aken aken de entries.  ing or noncontributing status)  the barn.
c. A sketch floor plan of the interior space arra				nensions in feet.
State Historic Preservation Office (SHPO) Us				Agra Daggarah Daggarah I. I
Concur with above survey opinion on National F  This is a locally designated property or par	•	. —		lore Research Recommended
Comments:				

Date: \_

Evaluated by (name/title):

Site Number **09-00887** Related District Number 09-00962

### **Iowa Site Inventory Form Continuation Sheet**

Page 1

Schlutsmeyer, Henry and Francis, House	Bremer
Name of Property	County
309 3 <sup>rd</sup> Ave SE	Waverly
Address	City

### 7. Description

This 2-story single-family house is estimated to have been built in 1900 according to Bremer County Assessor records. Property transfer records show the property acquired by Frances Schlutsmeyer in 1889 from W.M. Woodford as part of a four lot parcel – Lots 5,6,7,& 8. In the 1899 city directory, the Schlutsmeyer family were residing a half block to the west along 3<sup>rd</sup> Street SE. In 1906, the strip of land across the north of Lots 5 and 6 was sold for the construction of another house. By 1913 the city directory listed the Schlutsmeyer family living at 309 Madison St. (3<sup>rd</sup> Ave. SE). There are no known newspaper accounts for this Schlutsmeyer house. Therefore the Schlutsmeyer House was erected sometime between 1899 and 1913 or ca. 1900 the earliest possible date of construction.

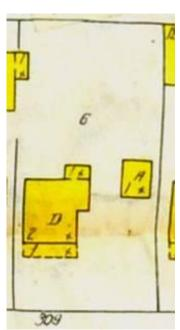
This 2½-story frame house is an example of a Queen Anne Style Front-Gable Roof form referred to as a "Suburban Cottage" in the vernacular typology developed by Jan Jennings and Herbert Gottfried in *American* Vernacular Design. It has a moderate pitched front-gable roof with wide returning cornices and deep eaves. A cross-gabled roof of similar proportions forms a shallow wing on the north façade and a gable wall dormer on the south façade. A 1-story flat roof enclosed porch spans the front facade with a low-pitched pediment with returning cornices over the entrance. It was originally an open porch as depicted in the 1927 Sanborn Map (right).

The Schlutsmeyer House has a rock-faced concrete block foundation with narrow -width wood clapboard for the first and second levels, a simple belt course separating the attic level, and corner board trim. The porch has a simple design that uses clapboard walls for the closed balustrade, diagonal lattice in the skirting, and paneled square columns at the corners and flanking the porch steps. A row of continuous 1/1 window units extends along walls of the enclosed porch. The tympanum of the pediment above the entrance is also clad in narrow clapboard. The

entrance sidelights and transom have been replaced with stained glass panels. Fenestration includes various sized single and paired 1/1 double-hung windows. The belt course and wide cornice board serve as window lintels for second floor units. The only exceptions in window type are the pairs of small single-light casement windows in each gable.

The house has a detached 1-story hipped-roof garage located northeast of the main building. Built in 1922 according to Bremer County Assessor records, it appears on the 1927 Sanborn Map above. It has a pediment roof with wide eaves and is clad in narrow wood clapboard siding with narrow corner board trim. The entrance bay opens to the south.

Alterations: porch enclosed (post-1927); gable windows changed (undated).; stained glass additions to porch (undated).



Site Number <u>09-00887</u>
Related District Number 09-00962

### **Iowa Site Inventory Form Continuation Sheet**

Page 2

Schlutsmeyer, Henry and Francis, House	Bremer
Name of Property	County
309 3 <sup>rd</sup> Ave SE	Waverly
Address	City

### 8. Significance

The Schlutsmeyer House is a good example of a post-turn-of-the-century Queen Anne Style Front-Gable House or Suburban Cottage. The house was part of the main wave of homebuilding in the neighborhood that extended from the 1880s through World War I. Its owners, Henry C. Schlutsmeyer and his wife, Francis, built the house in ca. 1900. The house qualifies for the National Register of Historic Places individually under Criterion C and both the house and garage are contributing resources in the historic district under Criteria A and C.

Henry C. Schlutsmeyer (1861-1930), was a native of Germany and came to Waverly at the age of 17. He married Francis Hagen (1860-1927) in 1884. At the time, Henry was in the dry goods business, perhaps with a relative, Henry F. Schlutsmeyer. By 1899 his partnership was with William Strotmann and the business was located at 222 E. Bremer Avenue – Schlutsmeyer & Strotmann. Henry and Francis eventually had two sons Ernest and Rudolph. By 1913, the city directory lists the dry goods business now at 123 E. Bremer Avenue as "H.C. Schlutsmeyer & Son Dry Goods Co." Ernest and his wife Beulah resided next door at 315 3<sup>rd</sup> Avenue SE in a house built in 1910.

Property transfer records show the property acquired by Frances [sic] Schlutsmeyer in 1889 from W.M. Woodford as part of a four lot parcel – Lots 5,6,7,& 8. In the 1899 city directory, the Schlutsmeyer family were residing a half block to the west along 3<sup>rd</sup> Street SE. In 1906, the strip of land across the north of Lots 5 and 6 was sold for the construction of another house on the same original multi-block parcel. Eventually, a house was constructed for Ernest Schlutsmeyer and his family.

#### 9. Sources

Atlas of Bremer County, Iowa. Waverly, Iowa: Waverly Publishing Company, 1917.

Atlases of Bremer County. microfilm copies of atlases for 1875, 1894 and 1927, Waverly Public Library.

Bremer County History Book Committee. *Bremer County History, 1985.* Dallas, Texas: Taylor Publishing, 1985.

Grawe, Joseph F. *History of Bremer County, Iowa, Volumes I and II.* Chicago: S.J. Clarke Company, 1914.

Gue, Benjamin F. History of Iowa: From the Earliest Times to the Beginning of the Twentieth Century. Volume 4, Century History, Co., 1903, p. 225.

History of Butler and Bremer Counties, Iowa. Springfield, Illinois: Union Publishing, 1883.

Site Number <u>09-00887</u>
Related District Number <u>09-00962</u>

### **Iowa Site Inventory Form Continuation Sheet**

Page 3

Schlutsmeyer, Henry and Francis, House	Bremer
Name of Property	County
309 3 <sup>rd</sup> Ave SE	Waverly
Address	City

Sanborn Company Maps. New York: Sanborn Map Company, 1885, 1892, 1897, 1905, 1915, 1927, and 1927 updated to 1943.

Vertical file collection, Waverly Public Library.

Waverly building histories, miscellaneous bound volumes in reference collection, Waverly Public Library.

Waverly city directories, 1899 and 1913.

Waverly Heritage Days historical walking tour brochures for 1995, 1996, 1997, 1998, 1999 and 2000.

Waverly Historic Photo Collection, Waverly Public Library.

.

### Site Number $\underline{09\text{-}00887}$ Related District Number $\underline{09\text{-}00962}$

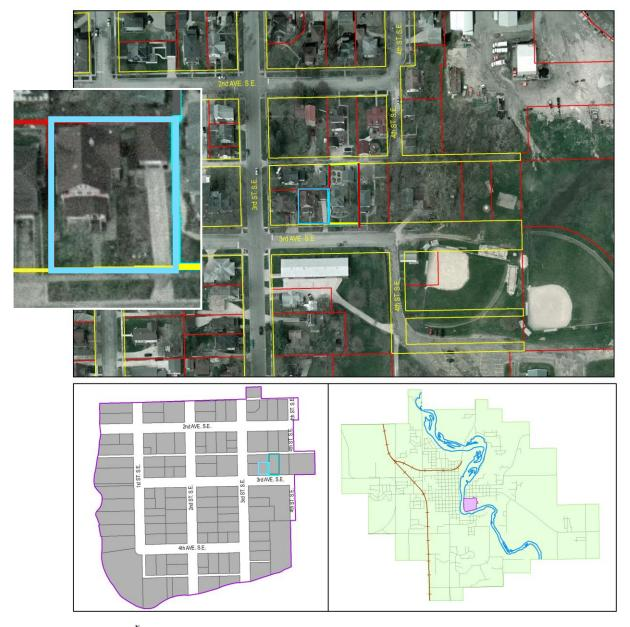
## **Iowa Site Inventory Form Continuation Sheet**

Page 4

Schlutsmeyer, Henry and Francis, House	Bremer
Name of Property	County
309 3 <sup>rd</sup> Ave SE	Waverly
Address	City

Site Map: Bremer County GIS Department, 12/2011.

### 309 3<sup>rd</sup> Avenue SE PIN 09-02-187-006





Site Number <u>09-00887</u>
Related District Number <u>09-00962</u>

## **Iowa Site Inventory Form Continuation Sheet**

Page 5

Schlutsmeyer, Henry and Francis, House	Bremer
Name of Property	County
309 3 <sup>rd</sup> Ave SE	Waverly
Address	City

Photographs: 309 3rd Ave. SE, looking northeast and northwest, Marlys Svendsen, photographer, 11/3/2011.






Site Number  $\underline{09\text{-}00887}$  Related District Number  $\underline{09\text{-}00962}$ 

## **Iowa Site Inventory Form Continuation Sheet**

Page 6

Schlutsmeyer, Henry and Francis, House	Bremer
Name of Property	County
309 3 <sup>rd</sup> Ave SE	Waverly
Address	City

Photograph: 309 3rd Ave. SE, porch entrance details, looking north, Marlys Svendsen, photographer, 11/3/2011



Site Number  $\underline{09\text{-}00887}$  Related District Number  $\underline{09\text{-}00962}$ 

# **Iowa Site Inventory Form Continuation Sheet**

Page 7

Schlutsmeyer, Henry and Francis, House	Bremer
Name of Property	County
309 3 <sup>rd</sup> Ave SE	Waverly
Address	City

Photographs: 309 3rd Ave. SE, looking northwest and garage, looking northeast, Marlys Svendsen, photographer, 11/3/2011.





Site Number <u>09-00887</u>
Related District Number <u>09-00962</u>

# **Iowa Site Inventory Form Continuation Sheet**

Page 8

Schlutsmeyer, Henry and Francis, House	Bremer
Name of Property	County
309 3 <sup>rd</sup> Ave SE	Waverly
Address	City

Photographs: streetscape, 309 and 315 3rd Ave. SE, looking north, Marlys Svendsen, photographer, 11/3/2011.



## **Iowa Site Inventory Form Continuation Sheet**

Page 9

Schlutsmeyer, Henry and Francis, House	Bremer
Name of Property	County
309 3 <sup>rd</sup> Ave SE	Waverly
Address	City

Photographs: 309 3rd Ave. SE, looking northwest and northeast, Justine Zimmer, IHSEMD, photographer, 4/23/2009.





### Site Number 09-00887 Related District Number 09-00962

# **Iowa Site Inventory Form Continuation Sheet**

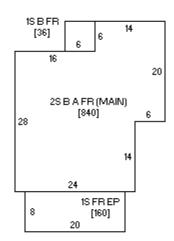
Page 10


Schlutsmeyer, Henry and Francis, House	Bremer
Name of Property	County
309 3 <sup>rd</sup> Ave SE	Waverly
Address	City

**Floor Plan:** Bremer County Assessor's website; available at: http://beacon.schneidercorp.com/PhotoEngine/Sketch.aspx?appid=330&keyvalue=0902187006&index=0&size=0; accessed 2/25/2012.

.







Sketch by www.camavision.com