State Historical Society of Iowa (November 2005)	Relationship: C	known boundaries (ent Contributing	known boundaries sted
1. Name of Property			
historic name Pothast, Henry A. a	and Pauline, House		
other names/site number .			
2. Location			
street & number 420 3 rd St SE city or town Waverly Legal Description: (If Rural) Towns (If Urban) Subdivision Origina	·		unty <u>Bremer</u> No. Section Quarter of Quarter Lot(s) S 50' Lot 3
3. State/Federal Agency Certific	<u> </u>		
4. National Park Service Certific	ation [Skip this Section]		
5. Classification			
Category of Property (Check only o	Number of Resou If Non-Eligible Properties Enter number of: buildings sites structure objects Total	Contribut	Property, enter number of:
Name of related project report or martitle Waverly's NW & SE Neighborhood 6. Function or Use		Ĥ	part of a multiple property examination). Iistorical Architectural Data Base Number 9-028
Historic Functions (Enter categories	from instructions)	Current Functions	(Enter categories from instructions)
01A Single Dwelling	non mondonomy	01A Single Dwelling	(Enter sategories from monastrono)
01C05 Garage		01C05 Garage	
7. Description			
Architectural Classification (Ente	r categories from instructions)	Materials (Enter categ	ories from instructions)
09A06 Hipped Roof, 2-Story (Ame	<u>rican Four-Square)</u>	foundation	10A Concrete Block
		walls (visible materia	al) <u>05E Aluminum</u>
		roof	08A Asphalt/Shingle
		other	
Narrative Description (⊠ SEE	CONTINUATION SHEETS	S, WHICH MUST BE (COMPLETED)
8. Statement of Significance			
Applicable National Register Criteri ☐ Yes ☐ No ☐ More Research R	ecommended A P ecommended B P ecommended C P	Property is associated with Property is associated with Property has distinctive ar	

County City	Bremer Waverly	Address 420 3 rd St SI	<u>E</u>					Site Number <u>09-00905</u> strict Number <u>09-00962</u>
□ A □ B □ C	Owned by a religiou for religious purpose Removed from its o A birthplace or grave A cemetery	es. riginal location.	□ F	A comme	emorative n 50 yea	ouilding, obje e property. rs of age or		eture.
Areas	of Significance (Er	nter categories from instruction	ons)		ificant l			
02 ARC	CHITECTURE			<u>1920</u> Other		\boxtimes check if c		mated date
	cant Person te if National Register C	riterion B is marked above)		Arch Archit	itect/Bu	uilder		
				Builde	r			
9. Maj	or Bibliographical							
	raphy ⊠ See continu ographic Data	ation sheet for citations of the	e books	, articles, a	nd other s	ources used i	in preparing	this form
	ierences (OPTIONAL) Easting	Northing		2 4	Zone —	Easting		Northing
11 For	See continuation s m Prepared By	heet for additional UTM refer	ences o	or comment	S			
name/ti organiz street & city or t	itle <u>Marlys Svends</u> cation <u>for City of W</u> k number <u>N3834 D</u> own <u>Sarona</u>		ation_		Si	tate <u>WI</u>		date <u>9/2012</u> phone <u>715/469-3300</u> code <u>54870</u>
	IONAL DOCUMEN LL PROPERTIES	ITATION (Submit the follo	owing i	tems with t	he comp	leted form)		
1. Ma ₁ 2. Site 3. Pho currence	p: showing the prope e plan: showing posit otographs: represer ator of the negatives ds to be provided be Roll Roll Roll See continuation she Photos/illustrations w		tures o otos. I Italog s ntory s Fra Fra Fra de cata in this	n the site of the photosheet need ite: Imme/slot # Im	os are tal s to be in for list of ory file.	ken as part of northelped with Dat Dat Dat Dat Dat photo roll o	of a survey the negation te Taken te Taken te Taken r slide entri	for which the Society is to be ves/slides and the following
 Far Bar 	,	List of structures and building	gs, knov	vn or estima	ated year	built, and con	tributing or n	oncontributing status)
a. b. c.	A sketch of the fram A photograph of the A sketch floor plan	ne/truss configuration in the loft showing the frame configuration in the interior space arrangion Office (SHPO) Use	nfigura gemen	ation along ts along w	one side	e. arn's exterio		
Concui	with above survey	opinion on National Regnated property or part	egister	r eligibility	′: 🗌 Ye	s 🗌 No 🛭	☐ More R	esearch Recommended
Comme	ents:							
Evalua	ted by (name/title):						_ Date:	

Site Number 09-00905
Related District Number 09-00962

Iowa Site Inventory Form Continuation Sheet


Page 1

Pothast, Henry A. and Pauline, House	Bremer
Name of Property	County
420 3 rd St SE	Waverly
Address	City

7. Description

This 2-story single-family house is estimated to have been built in 1920 according to Bremer County Assessor records. Henry Pothast acquired the parcel from Amelia Schlutsmeyer in September 1919 several years after her husband died. In March and April, 1920 newspaper accounts discuss Pothast building a new house on S. Harmon Street (3rd Street SE). Together, this information confirms a construction date of 1920 for the house.

The Pothast House is an example of a vernacular Hipped-Roof 2-story house form that was popularly known as the American Four-Square in the years before and after World War I. It has a moderate pitched hipped roof with wide eaves and a hipped dormer centered on the front slope. A broad front-gable roof porch spans the full front façade with steps offset on the north half. The house and



original garage are depicted in the 1927 Sanborn Map (at right).

The Pothast House has a rock-faced concrete block foundation with light pink mortar and wide aluminum clapboard-style siding on the walls covering the original narrow wood clapboard. The front porch has matching siding in the tympanum and a dark reddish brown brick used for construction of full height piers at the outer corners and a closed balustrade and foundation. The same brick is used for the balustrade for the wide concrete steps. A concrete cap finishes the brick balustrade and along the steps, it has a curved design. Like the house foundation, the porch brickwork has pink mortar. In 2012 the front porch has wood framed screen panels.

Fenestration includes various sized 1/1 double-hung windows in singles and pairs. On the front façade a pair of small windows is in the dormer while widely spaced large units are on the upper level. On the first floor, the feature group includes a cottage window with leaded lights in the upper sash and narrow 1/1 double-hung units placed on each side, all to the left of the entrance. On the south façade, a rectilinear hipped roof oriel has a group of three windows – a cottage window with six vertical lights in the upper horizontal sash and narrow 1/1 double-hung units to either side. On the north façade, a single light horizontal sash is in the front hallway. Elsewhere double-hung windows are asymmetrically and widely spaced.

The house has a detached 1-story single-bay garage located southwest of the house and accessed from 3rd Street SE via a long driveway on the south side of the house. Built in 1920 according to Bremer County Assessor records, it has a moderate-pitched, flared hipped roof with the original narrow wood clapboard siding retained. Both the passage door and overhead door have been replaced.

Alterations: porch screening (undated); aluminum siding (undated); garage changes (undated).

Site Number <u>09-00905</u> Related District Number 09-00962

Iowa Site Inventory Form Continuation Sheet

Page 2

Pothast, Henry A. and Pauline, House	Bremer
Name of Property	County
420 3 rd St SE	Waverly
Address	City

8. Significance

The Pothast House is an example of a vernacular Hipped-Roof 2-story house form that was popularly known as the American Four-Square in the years before and after World War I. Many examples built around the country were derived from pattern books and design services. The house was part of the main wave of homebuilding in the neighborhood that extended from the 1880s through the years following World War I. Its owners, Henry and Pauline Pothast, built the house in 1920. The house qualifies for the National Register of Historic Places as a contributing resource in the historic district under Criteria A and C. The garage is also considered contributing.

According to property transfer records, Amelia Schlutsmeyer sold this parcel to Henry (Heinrich) Pothast on September 29, 1919 several years after husband, Fred, died. On March 19, 1920 the *Bremer Independent* announced Henry's plans to build a new house on S. Harmon Street (3rd Street SE) for himself and his wife, Pauline. Construction of the house was part of a series of new houses built along the west side of the 400 block of 3rd Street SE between 1917 and 1924; several involved the replacement of earlier structures. The Pothasts resided here for several decades with Pauline dying in 1938 and Henry passing away in 1946. Both are buried in St Pauls Cemetery in Waverly.

9. Sources

Atlas of Bremer County, Iowa. Waverly, Iowa: Waverly Publishing Company, 1917.

Atlases of Bremer County. microfilm copies of atlases for 1875, 1894 and 1927, Waverly Public Library.

Bremer County History Book Committee. *Bremer County History, 1985.* Dallas, Texas: Taylor Publishing, 1985.

Grawe, Joseph F. History of Bremer County, Iowa, Volumes I and II. Chicago: S.J. Clarke Company, 1914.

History of Butler and Bremer Counties, Iowa. Springfield, Illinois: Union Publishing, 1883.

Sanborn Company Maps. New York: Sanborn Map Company, 1885, 1892, 1897, 1905, 1915, 1927, and 1927 updated to 1943.

Vertical file collection, Waverly Public Library.

Waverly building histories, miscellaneous bound volumes in reference collection, Waverly Public Library.

Waverly city directories, 1899 and 1913.

Waverly Heritage Days historical walking tour brochures for 1995, 1996, 1997, 1998, 1999 and 2000.

Waverly Historic Photo Collection, Waverly Public Library.

Waverly newspapers: *Bremer Independent* – 3/19/1920 and 4/30/1920.

Iowa Site Inventory Form Continuation Sheet

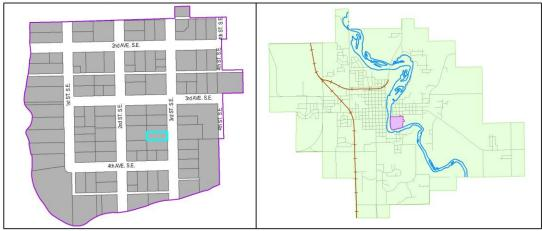
Page 3

Pothast, Henry A. and Pauline, House	Bremer
Name of Property	County
420 3 rd St SE	Waverly
Address	City

Site Map: Bremer County GIS Department, 12/2011.

420 3rd St SE PIN 09-02-190-007







Iowa Site Inventory Form Continuation Sheet

Page 4

Pothast, Henry A. and Pauline, House	Bremer
Name of Property	County
420 3 rd St SE	Waverly
Address	City

Photographs: 420 3rd St. SE, looking northwest and southwest, Marlys Svendsen, photographer, 11/3/2011.





Iowa Site Inventory Form Continuation Sheet

Page 5

Pothast, Henry A. and Pauline, House	Bremer
Name of Property	County
420 3 rd St SE	Waverly
Address	City

Photographs: 420 3rd St. SE, looking northwest and garage, looking west, Justine Zimmer, IHSEMD, photographer, 4/23/2009.





Iowa Site Inventory Form Continuation Sheet

Page 6

Pothast, Henry A. and Pauline, House	Bremer
Name of Property	County
420 3 rd St SE	Waverly
Address	City

Photographs: 420 3rd St. SE, looking northwest and porch detail, looking west, Justine Zimmer, IHSEMD, photographer, 4/23/2009.





Site Number <u>09-00905</u> Related District Number <u>09-00962</u>

Iowa Site Inventory Form Continuation Sheet

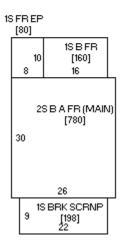
Page 7

Pothast, Henry A. and Pauline, House	Bremer
Name of Property	County
420 3 rd St SE	Waverly
Address	City

Floor Plan: Bremer County Assessor's website; available at: http://beacon.schneidercorp.com/PhotoEngine/Sketch.aspx?appid=330&keyvalue=0902190007&index=0&size=0; accessed 3/14/2012.



2dDET GRG [280] 14



Sketch by www.camavision.com