State Historical Society of Iowa (November 2005)	State Inventory No. 09 Part of a district with Relationship: Contributes to a pote National Register Status 9-Digit SHPO Review & Non-Extant (enter ye	known bounds Contributing ential district w s:(any that app Compliance (aries (enter inv Moncontrib ith yet unknowi ly) Listed	outing n boundaries De-listed NH	
1. Name of Property					
historic name Stone, Cynthia, Ho	ouse				
other names/site number					
2. Location					
street & number 209 4 th Ave SE city or town Waverly Legal Description: (If Rural) Towns	·	wnship No.		Section Quarter	of Quarter
(If Urban) Subdivision Jacob 3. State/Federal Agency Certific		Block(s)	Lot(s) S	S half Lot 6	
4. National Park Service Certific					
5. Classification		<u> </u>			
Category of Property (Check only o building(s) district site structure object	Number of Resort If Non-Eligible Pro Enter number of: building sites structure objects Total	operty s		erty, enter number Noncontributing buildings sites structure objects Total	s
Name of related project report or more title Waverly's NW & SE Neighborhood 6. Function or Use	ls Historical & Architectur	al MPD	Historica 09-028	al Architectural Data Bas <u>3</u>	se Number
Historic Functions (Enter categories	from instructions)			categories from instructi	ons)
01A Single Dwelling		01A Single	<u>Dwelling</u>		
7. Description					
Architectural Classification (Ente	r categories from instructions)	Materials (Enter categories from	om instructions)	
09A02 Gable-Front-and-Wing	,	foundation	-	A Concrete Block	
oorto2 outro rront and rring					
		walls (visibl	e material) 05	<u>E Aluminum</u>	
		roof	<u>08</u> ,	A Asphalt/Shingle	
Narrative Description (⋈ SEE 8. Statement of Significance	CONTINUATION SHEET	other S, WHICH MU	JST BE COMP	PLETED)	
Applicable National Register Criteri ☐ Yes ☐ No ☐ More Research R	ecommended A F ecommended B F ecommended C F	Property is asso Property is asso Property has dis	ciated with significiated with the listinctive architect	_	sons.

County City	Bremer Waverly	Address 209 4 th Ave	<u>SE</u>					mber <u>09-00918</u> mber <u>09-00962</u>
□ A □ B □ C	Owned by a religiou for religious purpose Removed from its of A birthplace or grave A cemetery	es. riginal location.	□F	A comm	emorativ n 50 yea	e property.	ct, or structure.	nce within the past
Areas	of Significance (Er	nter categories from instruction	ons)		ificant			
02 ARC	CHITECTURE			1925			rca or estimated o ion	date
	cant Person e if National Register C	riterion B is marked above)		Archi Archi	_	uilder		
9. Maj	or Bibliographical			NTINUA	_ TION SH			
	aphy ⊠ See continu ographic Data	ation sheet for citations of the	e books	, articles, a	nd other s	ources used in	preparing this form	
	erences (OPTIONAL)	Northing		2 4	Zone —	Easting	Λ 	lorthing
11. For	See continuation si	heet for additional UTM refer	ences c	or commen	S			
name/ti organiz street & city or t	tle <u>Marlys Svends</u> ation <u>for City of W</u> number <u>N3834 D</u> own <u>Sarona</u>	· ·	ation (S	tate <u>WI</u>		9/2012 715/469-3300 54870
		TATION (Submit the follo	owing i	tems with	the comp	leted form)		
1. Maj 2. Site 3. Pho cura nee	e plan: showing posite btographs: representator of the negatives of the negatives of the provided be represented by the state of the negatives of the negative of the negatives of the negatives of the negative of the negatives o	rty's location in a town/city ion of buildings and struct itative black and white phor color slides, a photo/callow on this particular invey/slide sheet # //slide sheet # //slide sheet # et or attached photo & slidithout negatives are also F PROPERTIES, INCL	tures o otos. I stalog s ntory s Fra Fra Fra de cata in this s	n the site f the phot sheet need ite: me/slot # me/slot # alog sheed site invent	os are tal ds to be in for list of cory file.	ken as part of ncluded with t Date Date photo roll or	a survey for which the negatives/slide Taken Taken Slide entries.	es and the following
b.	A sketch of the fram A photograph of the	e/truss configuration in th loft showing the frame co of the interior space arran	onfigura	ation along	one side	e.		et.
		on Office (SHPO) Use						
Concur with above survey opinion on National Register eligibility: Yes No More Research Recommended This is a locally designated property or part of a locally designated district.								
Comme	ents:							
Evaluat	ted by (name/title):						Date:	

Site Number 09-00918
Related District Number 09-00962

Iowa Site Inventory Form Continuation Sheet

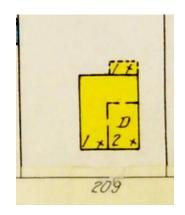
Page 1

Stone, Cynthia, House	Bremer
Name of Property	County
209 4 th Ave SE	Waverly
Address	City

7. Description

This 2-story single-family house is estimated to have been built in 1925 according to Bremer County Assessor records. It does not appear on the 1894 *Bremer County Atlas* map of the southeast quadrant, but is in place on the 1927 Sanborn Map. Property transfer records show no transfers for this parcel for the five years prior to this date. Together, this information suggests a construction date of ca. 1925 or earlier for the house though further research is recommended to confirm this date.

This frame house is an example of a vernacular Gable-Front-and-Wing, 2-Story house form. The roof plan includes a narrow, moderate pitched front-gable and a broad, similar pitched side gable. The front-gable end has a pent gable and the left hand side-gable has a shed-roof dormer. A shed roof porch is tucked in the shallow ell and extends forward on a concrete foundation. The porch roof is supported by square posts and presently has a balustrade consisting of widely spaced 2x2 inch square spindles. An examination of the 1927 Sanborn Map depiction (right) suggests that the porch is a later addition.



The Stone House has a parged concrete block foundation with wide-width clapboard-style aluminum siding for the walls. The intersecting gable roof

has narrow eaves. The pent gables have asphalt shingles on the horizontal edge. Fenestration for the house includes a mixture original 1/1 double-hung windows and replacement sash. A number of openings have reduced sized openings. The property has no garage but does feature a carport set back along the east façade with a parking pad to the south.

Alterations: front porch replacement balustrade, posts and foundation (undated); carport construction (undated); aluminum siding (undated); window replacements (undated).

8. Significance

The Stone House at 209 4th Avenue SE is an example of a vernacular Gable-Front-and-Wing, 2-Story house form built in ca. 1925 with a front porch added sometime after 1927. The house was built near the end of the major wave of homebuilding that extended from the 1880s through World War I in the neighborhood. Cynthia Stone is believed to be the house's first owner. Though the house has lost some of its integrity, it retains its original form and setting and is, therefore, considered significant as a contributing resource in the surrounding historic district under National Register Criteria A and C.

It appears that Stephen Stone owned this property prior to 1920 and that year transferred to his wife, Cynthia. She held it until 1930, six years after her husband's death, when she passed it to Linda Tabor et. al. In March 1935 it was transferred to W.H. Broadie who may have held it for some years as a rental property. At the time W.H. Broadie resided at 206 1st Ave. SE while his relative H.H. Broadie lived across the street at 222 4th Ave. SE.

Site Number <u>09-00918</u>
Related District Number <u>09-00962</u>

Iowa Site Inventory Form Continuation Sheet

Page 2

Stone, Cynthia, House	Bremer
Name of Property	County
209 4 th Ave SE	Waverly
Address	City

9. Sources

Atlas of Bremer County, Iowa. Waverly, Iowa: Waverly Publishing Company, 1917.

Atlases of Bremer County. microfilm copies of atlases for 1875, 1894 and 1927, Waverly Public Library.

Bremer County History Book Committee. Bremer County History, 1985. Dallas, Texas: Taylor Publishing, 1985.

Grawe, Joseph F. History of Bremer County, Iowa, Volumes I and II. Chicago: S.J. Clarke Company, 1914.

History of Butler and Bremer Counties, Iowa. Springfield, Illinois: Union Publishing, 1883.

Sanborn Company Maps. New York: Sanborn Map Company, 1885, 1892, 1897, 1905, 1915, 1927, and 1927 updated to 1943.

Waverly building histories, miscellaneous bound volumes in reference collection, Waverly Public Library.

Waverly city directories, 1899 and 1913.

Waverly Heritage Days historical walking tour brochures for 1995, 1996, 1997, 1998, 1999 and 2000.

Waverly Historic Photo Collection, Waverly Public Library.

Iowa Site Inventory Form Continuation Sheet

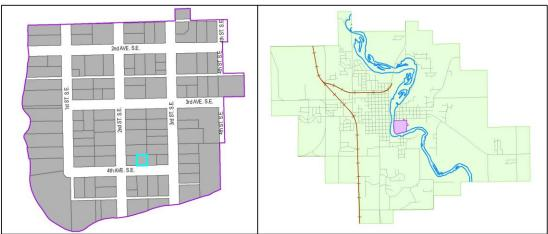
Page 3

Stone, Cynthia, House	Bremer
Name of Property	County
209 4 th Ave SE	Waverly
Address	City

Site Map: Bremer County GIS Department, 12/2011.

209 4th Ave SE PIN 09-02-328-004







Site Number $\underline{09\text{-}00918}$ Related District Number $\underline{09\text{-}00962}$

Iowa Site Inventory Form Continuation Sheet

Page 4

Stone, Cynthia, House	Bremer
Name of Property	County
209 4 th Ave SE	Waverly
Address	City

Photographs: 209 4th Ave. SE, looking northwest and northeast, Marlys Svendsen, photographer, 11/3/2011.





Site Number $\underline{09-00918}$ Related District Number $\underline{09-00962}$

Iowa Site Inventory Form Continuation Sheet

Page 5

Stone, Cynthia, House	Bremer
Name of Property	County
209 4 th Ave SE	Waverly
Address	City

Photographs: 209 4th Ave. SE, looking north, Justine Zimmer, IHSEMD, photographer, 4/23/2009.



Site Number <u>09-00918</u>
Related District Number <u>09-00962</u>

Iowa Site Inventory Form Continuation Sheet

Page 6

Stone, Cynthia, House	Bremer
Name of Property	County
209 4 th Ave SE	Waverly
Address	City

Photographs: 209 4th Ave. SE, looking northwest, Justine Zimmer, IHSEMD, photographer, 4/23/2009.





Site Number <u>09-00918</u> Related District Number <u>09-00962</u>

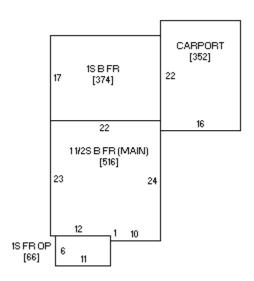
Iowa Site Inventory Form Continuation Sheet

Page 7

Stone, Cynthia, House	Bremer
Name of Property	County
209 4 th Ave SE	Waverly
Address	City

Floor Plan: Bremer County Assessor's website; available at: http://beacon.schneidercorp.com/PhotoEngine/Sketch.aspx?appid=330&keyvalue=0902328004&index=0&size=0; accessed 3/21/2012.





Sketch by www.camavision.com