Site Inventory Form State Historical Society of Iowa (November 2005)	Relationship: Contributes to a potential	known bour Contributing ential district s:(any that a Compliance	ndaries (enter g	own boundaries d
1. Name of Property				
historic name Broadie, Herbert H	. and Maude F., House			
other names/site number				
2. Location				
street & number 222 4 th Ave. SE city or town Waverly Legal Description: (If Rural) Towns	<u> </u>	□ v ownship No. 		o. Section Quarter of Quarter
(If Urban) Subdivision Jacob 3. State/Federal Agency Certific		Block(s)		Lot(s) Lot 16
4. National Park Service Certific	<u> </u>	-		
5. Classification	unon tomp uno oconor	<u>'1</u>		
Category of Property (Check only o	ne box) Number of Resc	urces withi	n Property	
✓ building(s)☐ district☐ site☐ structure☐ object	If Non-Eligible Properties In Enter number of: Suites In Enter number of: In Enter num	gs res		roperty, enter number of: Noncontributing 1 buildings ites structures objects 1 Total
Name of related project report or me Title Waverly's NW & SE Neighborhood 6. Function or Use				orical Architectural Data Base Number
Historic Functions (Enter categories	from instructions)	Current	Functions (En	nter categories from instructions)
01A Single Dwelling			le Dwelling	nor categories non mensioner,
01C05 Garage		01C05 G	<u>arage</u>	
7. Description				
Architectural Classification (Ente	categories from instructions)	Materials	S (Enter categorie	es from instructions)
05D Queen Anne		foundatio	n	04 Stone
09A06 Hipped Roof, 2-Story		walls (vis	sible material)	15B Vinyl
		roof		08A Asphalt/Shingle
Normative Description (M CFF	CONTINUIATION CHEE	other	MUCT DE CO	MDI ETED)
Narrative Description (SEE	CONTINUATION SHEE	15, WHICH	MUST BE CO	MIPLETED)
8. Statement of Significance Applicable National Register Criteria Yes ☐ No ☐ More Research R ☐ Yes ☐ No ☐ More Research R ☐ Yes ☐ No ☐ More Research R ☐ Yes ☐ No ☐ More Research R	ecommended A ecommended B ecommended C	Property is as Property is as Property has	ssociated with si ssociated with the distinctive archi	relevant National Register criteria) ignificant events. ne lives of significant persons. itectural characteristics. ormation in archaeology or history.

County <u>B</u> City <u>V</u>	<u>Bremer</u> Vaverly	Address <u>222 4th Ave.</u>	<u>SE</u>					umber <u>09-00921</u> umber <u>09-00962</u>
□ A C fc □ B R □ C A	Considerations Owned by a religious or religious purposes temoved from its oriq a birthplace or grave. a cemetery	s. ginal location.	□ F	A comm	emorative In 50 yea	e property.	ct, or structure.	nce within the past
Areas of	Significance (Ente	er categories from instruction	ns)		ificant I			
02 ARCH	IITECTURE			1897 Other		check if cir	rca or estimated o ion	date
	nt Person f National Register Crit	terion B is marked above)		Arcl Archi	nitect/Bu tect	uilder		
Narrativ	e Statement of	Significance (⊠ SE	E CO		ne, J.J.	HEETS, WH	ICH MUST BE	COMPLETED)
	Bibliographical I					·		•
Bibliograp	ohy 🛛 See continuat	tion sheet for citations of the	books	, articles, a	nd other s	ources used in	preparing this form	1
	raphic Data							
UTM Refere	ences (OPTIONAL) Easting	Northing			Zone	Easting	٨	lorthing
1	Lasting	Northing		2	20110	Lasting	,	iorumig
3				4	_			
Г	7 See continuation she	eet for additional UTM refer	ancas o	r commen	te.			
11. Form	Prepared By	cet for additional of five refer	CHOCS C	or commen				
		n, Svendsen Tyler, Ind).					
		verly, Historic Preserv		Commis	<u>sion</u>		date	<u>9/2012</u>
	number <u>N3834 De</u>	ep Lake Road						<u>715/469-3300</u>
	vn <u>Sarona</u>	ATION OF THE PARTY				ate <u>WI</u>	zip code	<u>54870</u>
		ATION (Submit the follo	wing it	tems with	the comp	leted form)		_
_	. PROPERTIES	y's location in a town/city	, or toy	vnehin				
 Site p Photo curato 	olan: showing position of the negatives of the negatives of the provided below Roll/s	on of buildings and struct ative black and white phor color slides, a photo/ca w on this particular invel slide sheet #	ures of otos. I talog s ntory si Fra Fra	n the site f the phot heet need	os are talds to be in	ken as part of ncluded with t Date Date	a survey for whi	
☐ Se		t or attached <i>photo</i> & s <i>li</i> c						
☐ Ph	otos/illustrations wit	hout negatives are also i	n this s	site inven	ory file.			
		PROPERTIES, INCL						huting status)
1. Farm: 2. Barn:	*	st of structures and building	js, knov	vii or estim	ateu year i	buiit, and contii	ibuting of noncontri	buling status)
a. A	sketch of the frame	truss configuration in th	e form	of drawin	g a typica	al middle bent	t of the barn.	
		oft showing the frame co the interior space arrang					dimensions in fe	2 t
		on Office (SHPO) Use					difficitisions in ici	Jt.
Concur w	ith above survey o	opinion on National Renated property or part	gister	eligibilit	/: 🗌 Ye	s 🗌 No 🗀] More Researd	ch Recommended
Commen	ts:							
Evaluated	d by (name/title):						Date:	

Site Number 09-00921
Related District Number 09-00962

Iowa Site Inventory Form Continuation Sheet

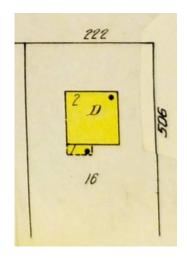
Page 1

Broadie, Herbert H. and Maude F, House	Bremer	
Name of Property	County	
222 4 th Ave SE	Waverly	
Address	City	

7. Description

This 2-story single-family house is estimated to have been built in 1901 according to Bremer County Assessor records. However, newspaper accounts from the spring and summer of 1897 establish its construction during that time by Herbert H. Broadie. Contractor for the project was J.J. Shane who completed the project in about four months. The house is listed in city directories at 314 Clay (4th Ave. SE) in 1899 and at 222 Clay St. in 1913. It does not appear on the 1894 *Bremer County* Atlas but does appear on the 1927 Sanborn Map (below, right). Together, this information identifies a construction date of 1897 rather than 1901.

This 2-story frame house is an example of a Queen Anne Style house using a Hipped Roof, 2-Story form. It has a moderate to steeply pitched hipped roof has narrow eaves all around. Three types of gabled dormers are present - a gable attic dormer on the east slope, off-set gable wall dormers on the east end of the north slope and the north end of the west slope, and a gable attic dormer near the peak of the north slope. Identical entrance porches are centered on the east and south facades. Each features a rebuilt five-sided deck with turned posts, fretwork, and scroll-cut brackets along the under edge of the five-sided combination hipped and gable roof. A pediment is located above the entrance steps on the center section of each roof with the tympanum clad in synthetic fish-scale shingles. The porch posts are the most elaborate millwork extant on the house with twelve bulbous turning stacked on top of one another on top of the squared bottom section. No balustrades are present nor appear to have been removed due to the short height of the decks from the ground.



The Broadie House has a stone block foundation with narrow clapboard-style vinyl siding on the walls and with a band of synthetic fish-scale shingles used for the wide band separating the two levels. Shingle siding is also used for the porch tympanums, the front of the gable attic dormers on the north and east facades, and the offset wall dormer peaks on the west and north facades. An exposed brick chimney is on the west façade.

Fenestration includes 1/1 double-hung windows widely spaced on both levels. The attic peaks have one intact rectangular single-light sash and the others have been boarded shut. One small decorative window typical of Queen Anne houses is located on the west façade; it includes a series of small square lights surrounding a center square light. The inclusion of 1/1 windows at the northeast and northwest corners on the first floor which have been angled, is another design feature typical of Queen Anne houses.

The house has a detached 1-story double-bay garage located south of the house and accessed from 3rd Street SE. Built in 1964 according to Bremer County Assessor records, it has a broad front-gable roof, narrow width clapboard-style vinyl siding, and twin overhead doors.

Iowa Site Inventory Form Related D

Site Number <u>09-00921</u>
Related District Number 09-00962

Page 2

Broadie, Herbert H. and Maude F, House	Bremer
Name of Property	County
222 4 th Ave SE	Waverly
Address	City

Alterations: porch deck rebuilding (undated); vinyl siding (undated); dormer window closure (undated); garage built (1964).

8. Significance

The Broadie House is an example of a modified Queen Anne Style house using a Hipped Roof, 2-Story form. The house was part of the main wave of homebuilding in the neighborhood that extended from the 1880s through World War I. Its owner/builders, Herbert and Maude Broadie, completed the house in 1897. Herbert worked as a druggist in Waverly for 65 years. The house qualifies for the National Register of Historic Places as a contributing resource in the historic district under Criteria A and C. The garage is considered noncontributing.

By the time Herbert and Maude Broadie had this house built in 1897, Herbert had been a part of the family drug store business for 14 years. Herbert was a graduate of the Chicago College of Pharmacy, and in 1883 became a partner in the new business his brother was setting up in Waverly – "A. A. Broadie & Brother." The business was originally located at 201 E. Bremer but in 1900 moved to 120 E. Bremer Ave. The drug store's slogan was "Get It at Broadie's." Herbert's brother Alfred died in 1912 and in 1914, Herbert became the sole proprietor of the Broadie's Drug Company and he bought the building in 1924 from his brother's widow. A news account from the April 7, 1943, *Bremer County Independent*, celebrates Broadie's 60th anniversary as a druggist. It appears on the following page. Herbert died in 1948 but the family kept the business going until 1963.

According to newspaper accounts, the Broadie House saw construction begin in June and the family moved in by mid-August. J.J. Shane of Waverly was the contractor.

9. Sources

Atlas of Bremer County, Iowa. Waverly, Iowa: Waverly Publishing Company, 1917.

Atlases of Bremer County. microfilm copies of atlases for 1875, 1894 and 1927, Waverly Public Library.

Bremer County History Book Committee. Bremer County History, 1985. Dallas, Texas: Taylor Publishing, 1985.

Grawe, Joseph F. History of Bremer County, Iowa, Volumes I and II. Chicago: S.J. Clarke Company, 1914.

History of Butler and Bremer Counties, Iowa. Springfield, Illinois: Union Publishing, 1883.

Sanborn Company Maps. New York: Sanborn Map Company, 1885, 1892, 1897, 1905, 1915, 1927, and 1927 updated to 1943.

Vertical file collection, Waverly Public Library.

Waverly building histories, miscellaneous bound volumes in reference collection, Waverly Public Library.

Waverly city directories, 1899 and 1913.

Page 3

Broadie, Herbert H. and Maude F, House	Bremer
Name of Property	County
222 4 th Ave SE	Waverly
Address	City

Waverly Heritage Days historical walking tour brochures for 1995, 1996, 1997, 1998, 1999 and 2000.

Waverly Historic Photo Collection, Waverly Public Library.

Waverly newspapers: Bremer County Independent - 7/22 & 7/29/1897; 8/7/1924; 4/7/1943.



Source: "Concludes Sixty Years as Local Druggist," Bremer County Independent, April 7, 1943.

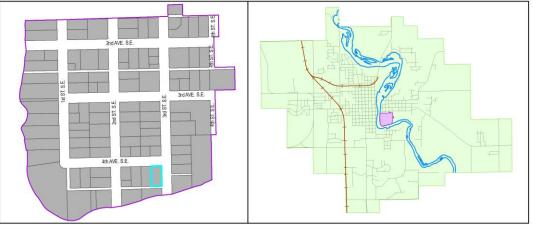
Page 4

Broadie, Herbert H. and Maude F, House	Bremer
Name of Property	County
222 4 th Ave SE	Waverly
Address	City

Site Map: Bremer County GIS Department, 12/2011.

222 4th Ave SE PIN 09-02-330-005







Page 5

Broadie, Herbert H. and Maude F, House	Bremer
Name of Property	County
222 4 th Ave SE	Waverly
Address	City


Photographs: 222 4th Ave. SE, looking southeast and porch detail, looking south, Marlys Svendsen, photographer, 11/3/2011.





Page 6

Broadie, Herbert H. and Maude F, House	Bremer
Name of Property	County
222 4 th Ave SE	Waverly
Address	City



Site Number $\underline{09\text{-}00921}$ Related District Number $\underline{09\text{-}00962}$

Iowa Site Inventory Form Continuation Sheet

Page 7

Broadie, Herbert H. and Maude F, House	Bremer
Name of Property	County
222 4 th Ave SE	Waverly
Address	City

Photographs: 222 4th Ave. SE, looking west and northwest, Marlys Svendsen, photographer, 11/3/2011.





Site Number <u>09-00921</u>
Related District Number <u>09-00962</u>

Iowa Site Inventory Form Continuation Sheet

Page 8

Broadie, Herbert H. and Maude F, House	Bremer
Name of Property	County
222 4 th Ave SE	Waverly
Address	City

Photographs: 222 4th Ave. SE, looking southeast and south, Justine Zimmer, IHSEMD, photographer, 4/23/2009.





Site Number $\underline{09\text{-}00921}$ Related District Number $\underline{09\text{-}00962}$

Iowa Site Inventory Form Continuation Sheet

Page 9

Broadie, Herbert H. and Maude F, House	Bremer
Name of Property	County
222 4 th Ave SE	Waverly
Address	City

Photographs: 222 4th Ave. SE, looking southwest and west, Justine Zimmer, IHSEMD, photographer, 4/23/2009.





Site Number <u>09-00921</u>
Related District Number <u>09-00962</u>

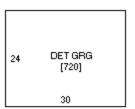
Iowa Site Inventory Form Continuation Sheet

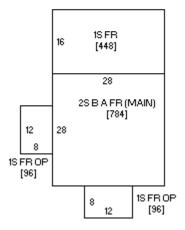
Page 10

Broadie, Herbert H. and Maude F, House	Bremer
Name of Property	County
222 4 th Ave SE	Waverly
Address	City

Floor Plan: Bremer County Assessor's website; available at: http://beacon.schneidercorp.com/PhotoEngine/Sketch.aspx?appid=330&keyvalue=0902330005&index=0&size=0; accessed 3/23/2012.







Sketch by www.camavision.com