Site Inventory Form State Historical Society of Iowa (November 2005)	Relationship: C	known boundaries (enter Contributing \(\) Noncontial district with yet unker (any that apply) List Compliance (R&C) Num	nown boundaries ed De-listed NHL DOE
1. Name of Property			
historic name <u>Unnamed House</u>			
other names/site number			
2. Location			
street & number 210 3 rd Ave SW city or town Waverly Legal Description: (If Rural) Towns (If Urban) Subdivision Wm. S 3. State/Federal Agency Certifice 4. National Park Service Certifice	Sturdevant's Addition Blo ation [Skip this Section]		nty <u>Bremer County</u> lo. Section Quarter of Quarter
5. Classification			
Category of Property (Check only o building(s) district site structure object	ne box) If Non-Eligible Properties Enter number of: buildings sites structure objects Total	perty If Eligible I Contributin	Property, enter number of: ng Noncontributing 2 buildings sites structures objects 2 Total
Name of related project report or martitle Waverly SW Quadrant Hist. & Arch	Curvoy	"N/A" if the property is not pa	storical Architectural Data Base Number
6. Function or Use			
Historic Functions (Enter categories	from instructions) Current Fu	nctions (Enter categories f	from instructions)
01A01 Single Dwelling		01A01 Single Dwelling	g
01C05 Garage		01C05 Garage	
01C05 Garage		01C05 Garage	
7. Description			
Architectural Classification (Ente	r categories from instructions)	Materials (Enter categor	ries from instructions)
09A10 1½-Story		foundation	16 Clay Tile (Block)
06D Tudor Revival		walls (visible material)	15B Vinyl
		roof	08A Asphalt
Narrative Description (⋈ SEE 8. Statement of Significance Applicable National Register Criteri			·
 Yes □ No □ More Research R □ Yes ☒ No □ More Research R ☒ Yes □ No □ More Research R □ Yes ☒ No □ More Research R 	tecommended A P tecommended B P tecommended C P	roperty is associated with roperty is associated with roperty has distinctive arc	significant events. the lives of significant persons.

County City	Bremer Waverly	Address 210 3 rd Ave S	<u>SW</u>			Site Number 09-01441 District Number 09-00961
□ A □ B □ C	Considerations Owned by a religious for religious purpose Removed from its or A birthplace or grave A cemetery	s. iginal location.	☐ F A cor	nmemorative than 50 yea		or structure. hieved significance within the past
Areas o	of Significance (En	ter categories from instructio	0 19		te	a or estimated date n
(Complete		iterion B is marked above)	Ai <u>ui</u> Bi <u>ui</u>	r chitect/Bu chitect nknown uilder nknown		
			E CONTINI	JATION SH	HEETS, WHIC	CH MUST BE COMPLETED)
	or Bibliographical	ation sheet for citations of the	hooks article	s and other s	ources used in n	proparing this form
	ographic Data	ation sheet for citations of the	books, article	s, and other s	ouices used iii p	repairing this form
	erences (OPTIONAL)					
Zone	Easting	Northing		Zone	Easting	Northing
1				2		
3				4		
	☐ See continuation sh	neet for additional UTM refere	ences or comn	ents		
11. For	m Prepared By					
	tle Marlys Svendse					
		<u>vier, Inc. for the Waverly</u>	y HPC	•		date <u>5/16/2015</u>
	number <u>N3834 D</u> own <u>Sarona</u>	еер саке ка.		C.	tate WI	telephone <u>715/469-3300</u> zip code 54870
		TATION (Submit the follo	wing itoms w			21p code <u>54070</u>
	L PROPERTIES	TATION (Submit the folio	wing items w	itii tiie comp	ieteu ioiiii)	
1. Map 2. Site 3. Pho cura need FOR CE 1. Fari 2. Bar a.	o: showing the proper o: plan: showing positive plan: showing positive plan: showing plan: showi	or color slides, a photo/cat ow on this particular inver- slide sheet # slide sheet # slide sheet # et or attached photo & slide thout negatives are also in	ures on the sotos. If the potalog sheet in the potalog sheet in the potalog sheet in the potalog sheet in this site in the potalog sheet in the potalog shee	ite in relation notos are taleeds to be in t # t # t # leet for list of entory file. OLLOWING timated year wing a typical	cen as part of a ncluded with the Date 1 Date 1 photo roll or sl G AS WELL built, and contributal	Faken Faken Flaken
C.	A sketch floor plan o	f the interior space arrang	gements alon	g with the ba	arn's exterior di	imensions in feet.
		on Office (SHPO) Use				
		opinion on National Re nated property or part o		- —		More Research Recommended
Comme	ents:					

Date: __

Evaluated by (name/title):

Iowa Department of Cultural Affairs State Historical Society of Iowa

Iowa Site Inventory Form Continuation Sheet

Site Number <u>09-01441</u>
Related District Number <u>09-00961</u>

Page 1

_
Bremer
County
Waverly
City

7. Description

The Unnamed House at 210 3rd Ave SW is estimated to have been constructed in 1938 according to the Bremer County Assessor's records. The house footprint does not appear on any of the Sanborn Maps. The form and design or typical for a house from the 1920s or 1930s. It appears that a ca. 1938 date is consistent with other facts for this building.

The house is an example of a 1½-story Side-Gabled house built in the Tudor Revival Style. The house has a steeply pitched side-gable roof with narrow eaves and returning cornices on the gable ends. A shallow projecting wing with a similar roof profile is set off-center; a contiguous gabled entrance bay is on the right side with a semi-circular arched recessed opening in front of the flat-topped door. The house's foundation is faced in clay tile brick likely manufactured at one of the Mason City brick and tile works. The walls are clad in narrow-width clapboard style vinyl siding. The asymmetrical front façade has various combinations of single and paired 6/1 or 8/1 double-hung windows in the projecting wing; single and paired units are also on both levels of the gabled ends. Two detached garages (one from 1938 facing the alley, and the second two-car garage facing 3rd Ave SW built in 1950) are clad in matching vinyl siding with newer overhead doors. Both are considered non-contributing.

8. Significance

The Unnamed House at 210 3rd Ave SW is considered a contributing resource in the Sturdevant SW Historic District. Though it has lost some integrity with the installation of synthetic siding, it retains its overall form and window placement. It is among the wave of houses built from the end of the Great Depression through the post-WW II housing boom on vacant lots in the neighborhood. The district qualifies for the National Register of Historic Places as a well-preserved collection of mid and late 19th century and early 20th century architectural styles and vernacular house forms located in Waverly's southwest residential neighborhood. The neighborhood developed as a middle class and working class residential district from the late 1850s through the mid-20th century.

Historical Background for Waverly¹

Waverly was established in 1853 along the Cedar River in Waverly Township located in southeastern Bremer County. It was designated as the county seat for Bremer County the same year that the county was officially organized and was formally incorporated in 1859. Like most Iowa towns established before the Civil War, growth during the early 1860s was deferred until after the war came to a close. Waverly's first railroad, the Cedar Falls and Minnesota Railroad was extended to Waverly in 1864. Eventually track was also laid for other branch lines and an electric interurban. By 1917 track for branch lines was absorbed by the Chicago and Great Western Railroad and the Chicago, Rock Island and Pacific Railroad. Track for the electric interurban – the Waterloo, Cedar Falls, and Northern – was laid in 1910 but usage was never as substantial as predicted.

Waverly grew in the manner typical of other lowa county seats in the late 19th and early 20th century. Its commercial center extended along the east-west route of Bremer Avenue on both sides of the Bremer Avenue

¹ The historical background information is largely drawn from the *Waverly, Iowa: An Architectural Heritage*, (Waverly, Iowa: City of Waverly), 1977.

Iowa Department of Cultural Affairs State Historical Society of Iowa

Iowa Site Inventory Form Continuation Sheet

Site Number <u>09-01441</u>
Related District Number <u>09-00961</u>

Page 2

_
Bremer
County
Waverly
City

Bridge that crossed the L-shaped course of the Cedar River as it passed through the center of town. The county courthouse was located outside of the commercial area on a slight prominence at the east end of Bremer Avenue. Residential districts grew up in the four quadrants formed by the intersecting main street and river. The broad, generally flat profile of both the business district and early residential neighborhoods saw the regular occurrence of flooding resulting in the gradual replacement of most first generation frame building stock. German immigrants were among the largest ethnic group to populate Waverly during the 19th century establishing religious institutions with ethnic affiliations such as St. Paul's Lutheran Church in the northwest quadrant, St. Mary's Roman Catholic Church in southeast quadrant, and the German Methodist Church.

Bremer County and its county seat of Waverly prospered during the late 19th and early 20th century becoming a retail and professional services center for Bremer County and sections of adjacent Butler County. The county's standing as the "Dairy Spot of Iowa," gave rise to a number of dairy industries including a manufacturing plant operated by the Carnation Milk Products Company for the production of condensed milk in the 1920s. Population stood at 16,300 people in 1900 before the growth rate slowed before World War I. By 1930 population topped 17,000. Expansion of a Lutheran seminary in Waverly first located in the community in 1879 through the relocation of Wartburg College to the community in 1939 was a cultural and economic stimulus for the community. Waverly continued to add a 1,000 people per decade until 1950 when the post-War boom saw growth accelerate to more than 21,000 by 1960. During the past 50 years population has slowed somewhat topping out at 23,325 in 2000.

Historical Background for the Unnamed House at 210 3rd Ave SW:

The Unnamed House at 210 3rd Ave SW is located in the southwest quadrant of Waverly that includes additions platted by early Waverly settlers, Ira Sturdevant and his son William Sturdevant. The Sturdevant family moved to the unsettled area along the Cedar River in the mid-1850s. Ira received a 40-acre federal land grant based on his military service in the War of 1812. William acquired 80 acres of adjoining land to the north of his father's 40-acre parcel. In 1857 the William Sturdevant's Addition was laid out and in 1860 the Ira Sturdevant Addition was platted. This house is located on Block 4 of William Sturdevant's Addition. Growth remained relatively slow in these subdivisions until after the Civil War. Construction of this house occurred at the end of the Depression decade before housing slowed down as a result of scarcity of materials during World War II.

The Unnamed House was constructed in 1938 according to the Bremer County Assessor's records. This date is consistent with the form and design of the house popularized during the Depression years for Tudor Revival variations of small house forms. By the post-WW II boom years, the house was occupied by members of the Kellner family. In 1976 the house passed from Amanda Maye Kellner's estate to Paul Kellner and other descendants.

9. Sources

Atlas of Bremer County, Iowa. Waverly, Iowa: Waverly Publishing Company, 1917.

Atlases of Bremer County. Microfilm copies of atlases for 1875, 1894 and 1927, Waverly Public Library.

Bremer County Auditor's Office, Property Transfer Records.

Iowa Site Inventory Form Continuation Sheet

Site Number 09-01441
Related District Number 09-00961

Page 3

_
Bremer
County
Waverly
City

Bremer County History Book Committee. *Bremer County History, 1985.* Dallas, Texas: Taylor Publishing, 1985.

City directories, 1899 and 1913.

Grawe, Joseph F. History of Bremer County, Iowa, Volumes I and II. Chicago: S.J. Clarke Company, 1914.

History of Butler and Bremer Counties, Iowa. Springfield, Illinois: Union Publishing, 1883.

Page, William C. Reconnaissance Historical and Architectural Survey of Black Hawk and Bremer Counties, lowa, Volume I. Black Hawk and Bremer Counties Preservation Partnership and State Historical Society of lowa, August 21, 1992.

Sanborn Company Maps. New York: Sanborn Map Company, 1885, 1892, 1897, 1905, 1915, 1927, and 1927 updated to 1943.

Waverly building histories, miscellaneous bound volumes in reference collection, Waverly Public Library.

Waverly Heritage Days historical walking tour brochures for 1995, 1996, 1997, 1998, 1999, 2000 and 2009. Vertical file collection, Waverly Public Library.

Site Number <u>09-01441</u> Related District Number <u>09-00961</u>

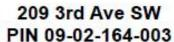
Iowa Site Inventory Form Continuation Sheet

Page 4

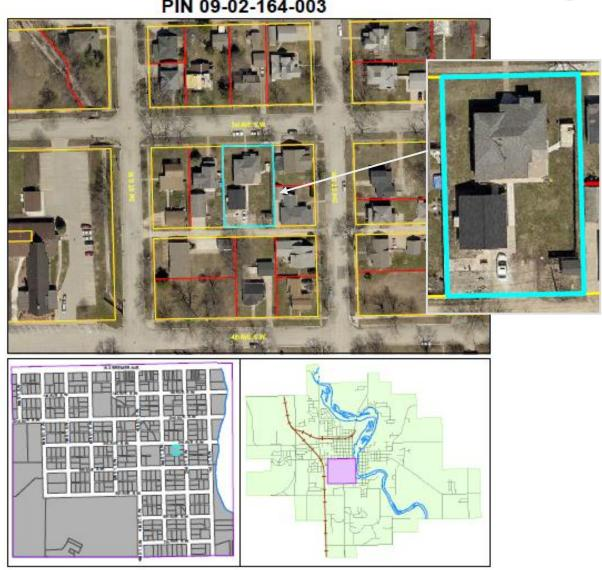
_Unnamed House	Bremer
Name of Property	County
210 3 rd Ave SW	Waverly
Address	City

Additional Information:

Waverly Southwest Quadrant Historical and Architectural Survey Map (Bremer County GIS Department, 3/26/2014).









Site Number <u>09-01441</u> Related District Number <u>09-00961</u>

Iowa Site Inventory Form Continuation Sheet

Page 5

_Unnamed House	Bremer
Name of Property	County
210 3 rd Ave SW	Waverly
Address	City



Photographs: 210 3rd Ave SW, looking southeast and southwest, **11/28/2014**, Andrew Bell, Svendsen Tyler, photographer.



Site Number $\underline{09-01441}$ Related District Number $\underline{09-00961}$

Iowa Site Inventory Form Continuation Sheet

Page 6

Unnamed House	Bremer
Name of Property	County
210 3 rd Ave SW	Waverly
Address	City

Photographs: 210 3rd Ave SW, looking south, 11/28/2014, Andrew Bell, Svendsen Tyler, photographer.





Iowa Site Inventory Form Continuation Sheet

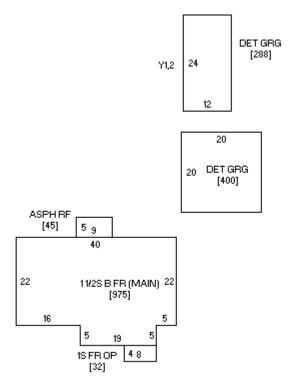
Site Number <u>09-01441</u>
Related District Number <u>09-00961</u>

Page 7

_Unnamed House	Bremer
Name of Property	County
210 3 rd Ave SW	Waverly
Address	City

Plan: Bremer County Assessor website photograph and plan available at: https://beaconbeta. schneidercorp.com/ Application.aspx?AppID=330&LayerID=3621&PageTypeID=4&PageID=2342&Q=1477123633&KeyValue=0902160008; accessed 5/16/2015.





Sketch by www.camavision.com

lowa Department of Cultural Affairs State Historical Society of Iowa

Iowa Site Inventory Form Continuation Sheet

Site Number $\underline{09\text{-}01441}$ Related District Number $\underline{09\text{-}00961}$

Page 8

Unnamed House	Bremer
Name of Property	County
210 3 rd Ave SW	Waverly
Address	City